
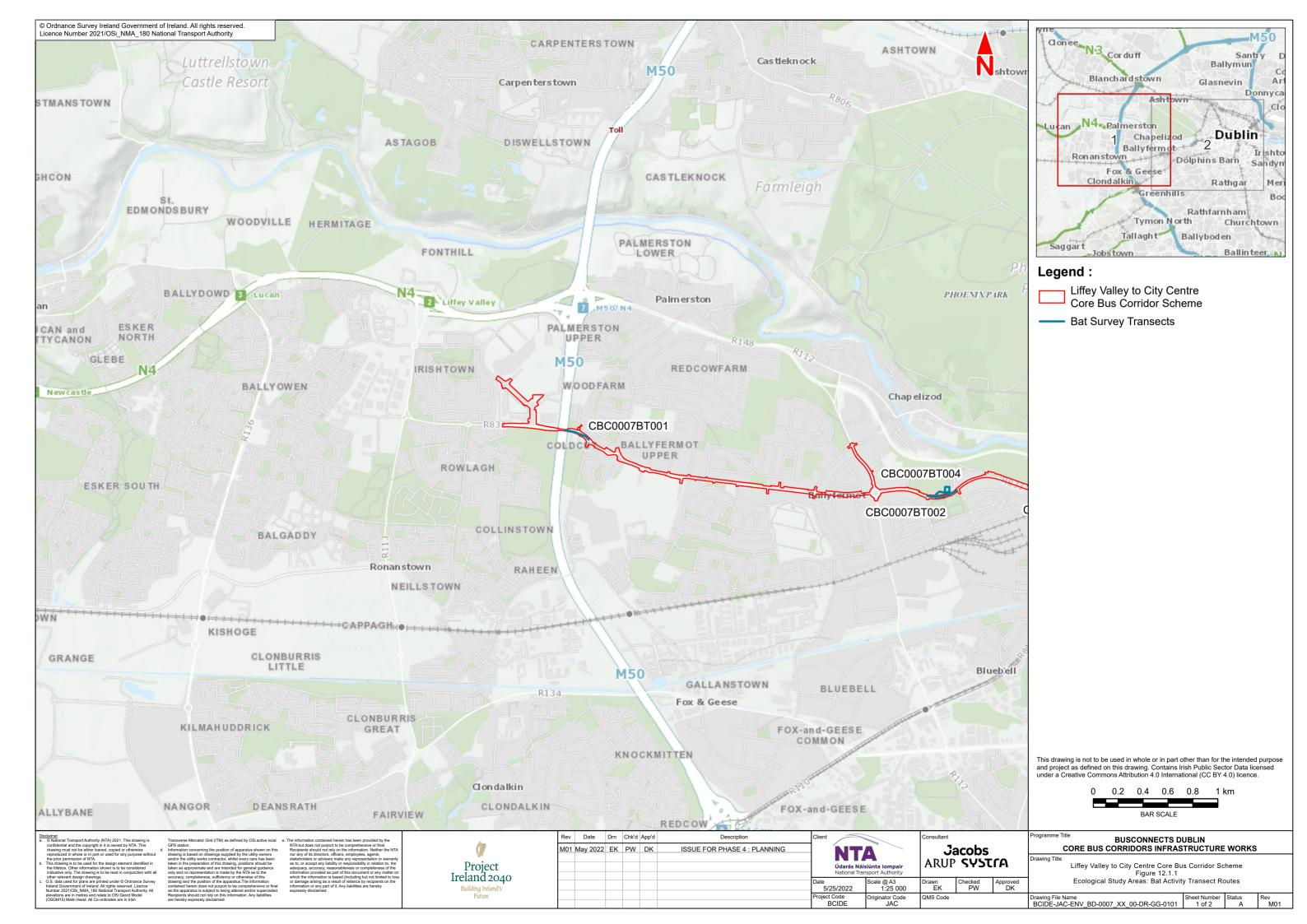
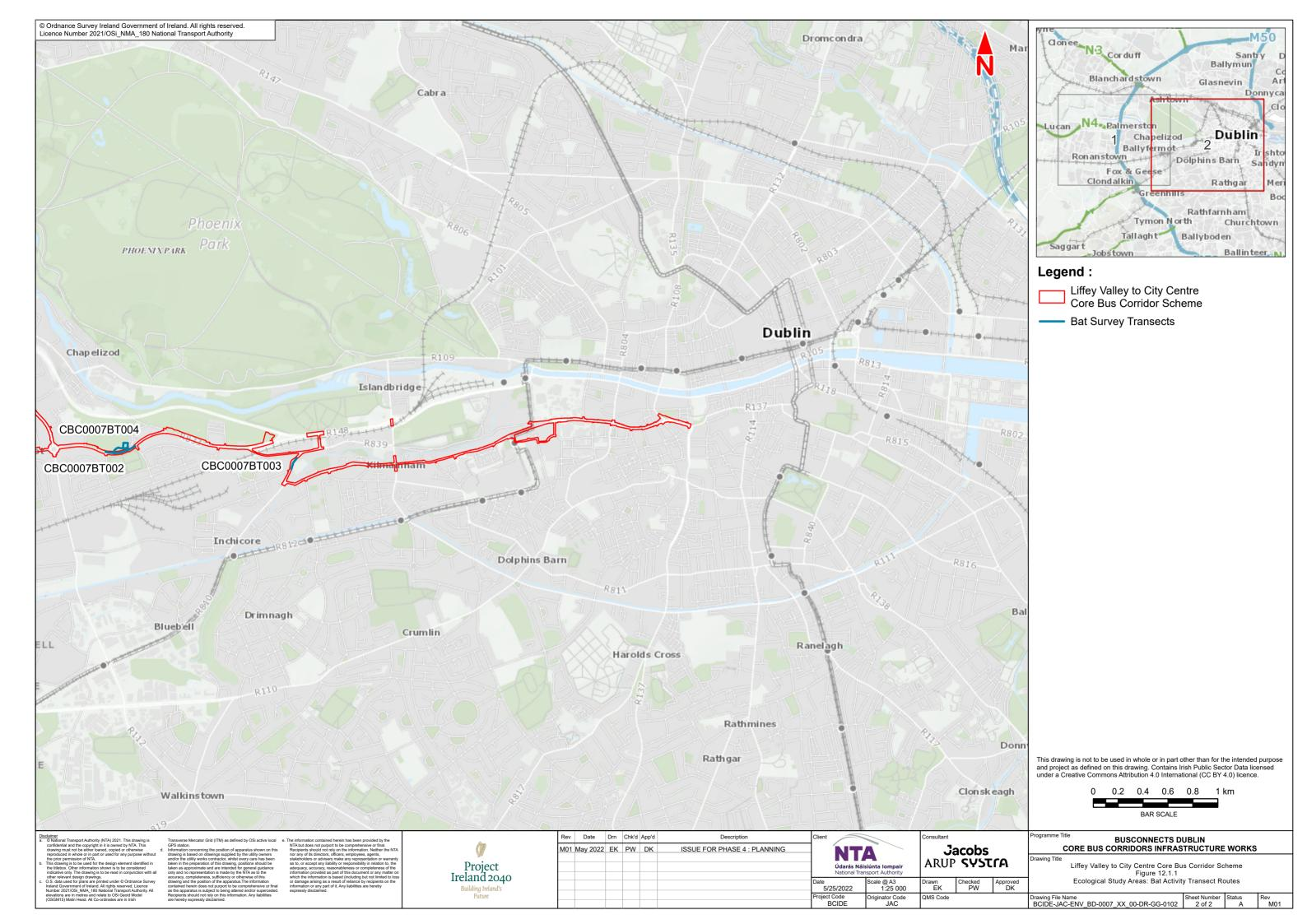
12.1.1 Ecological Study Areas: Bat Activity Transect Routes







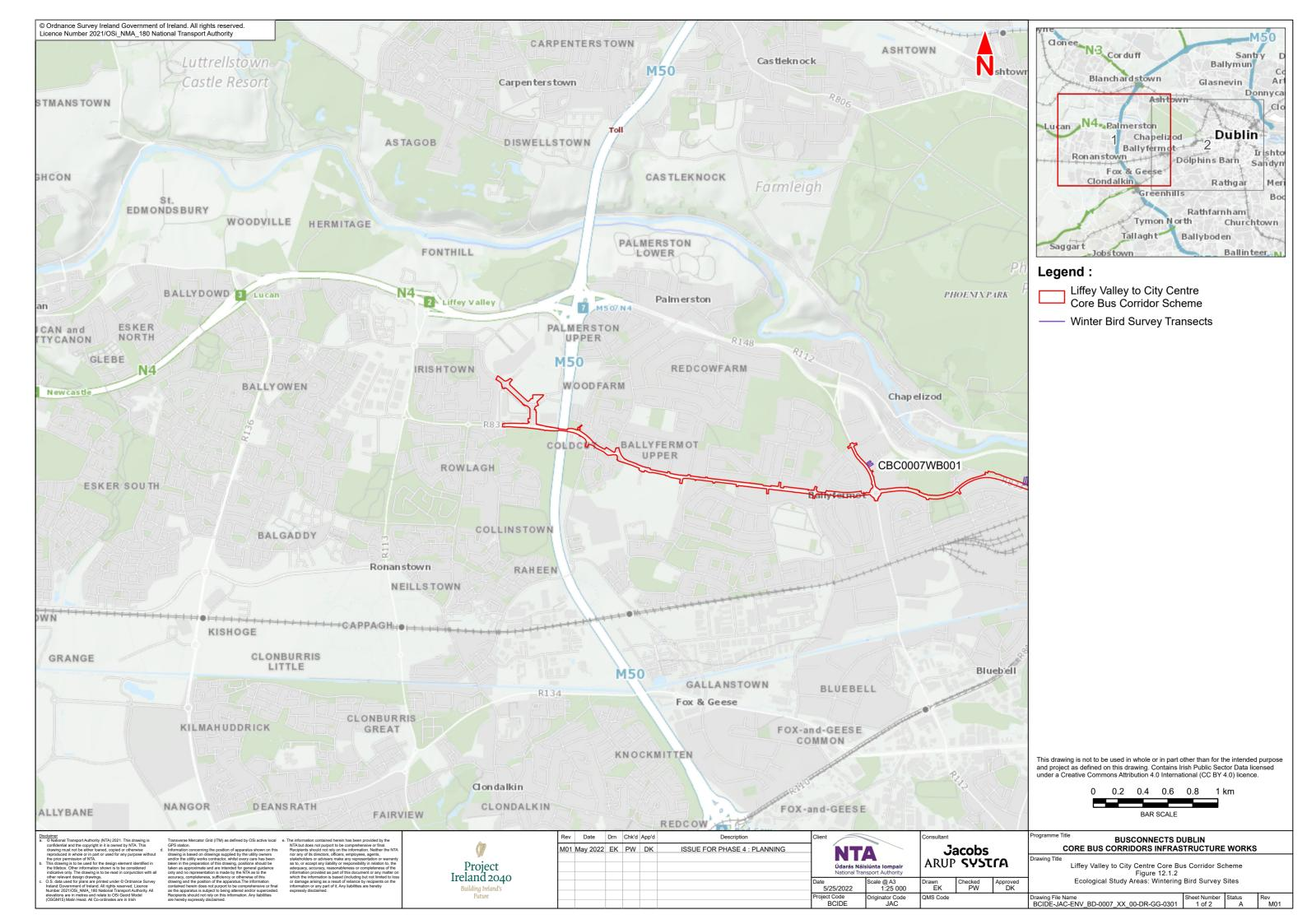


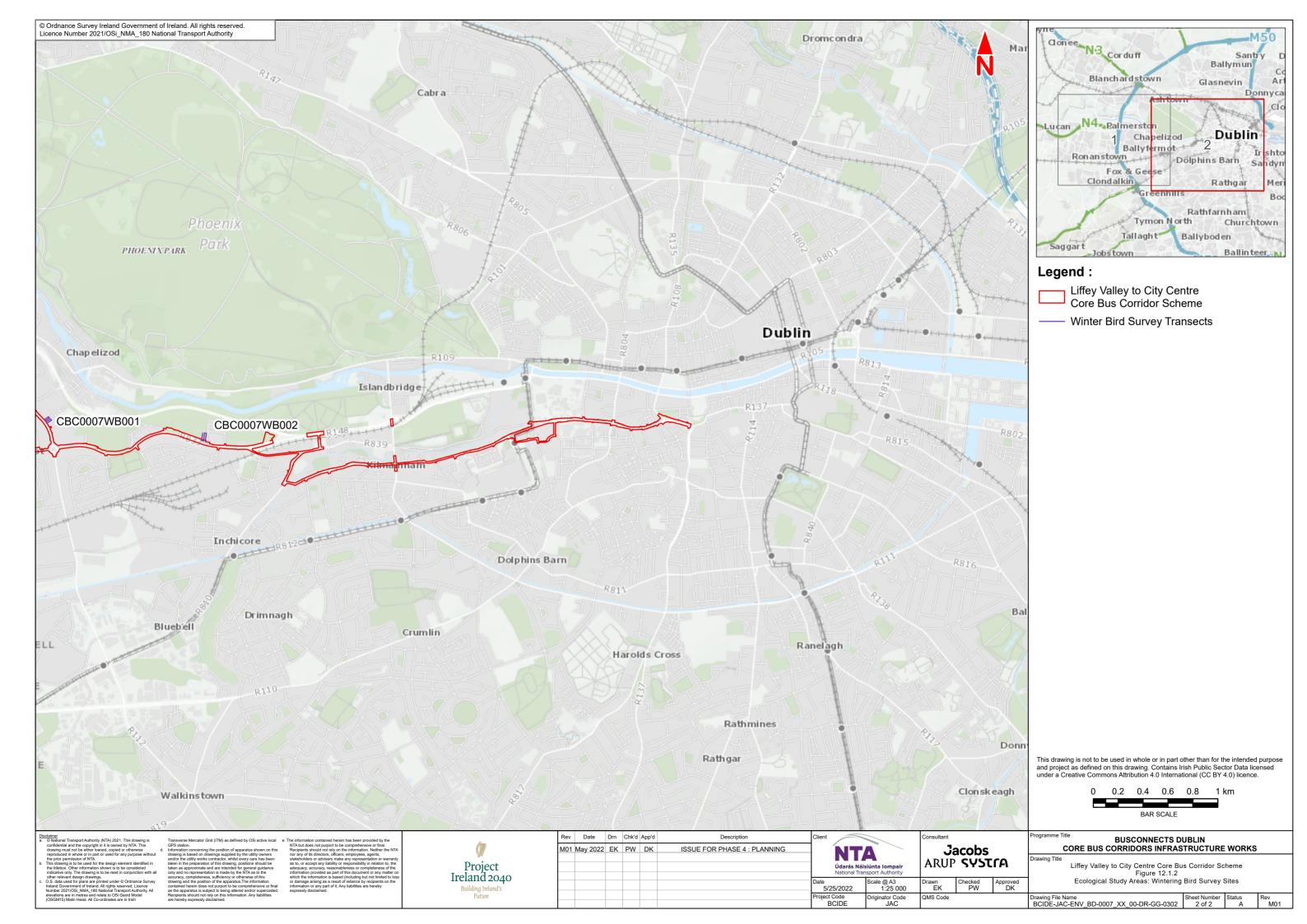


12.1.2
Ecological Study Areas:
Wintering Bird Survey Sites







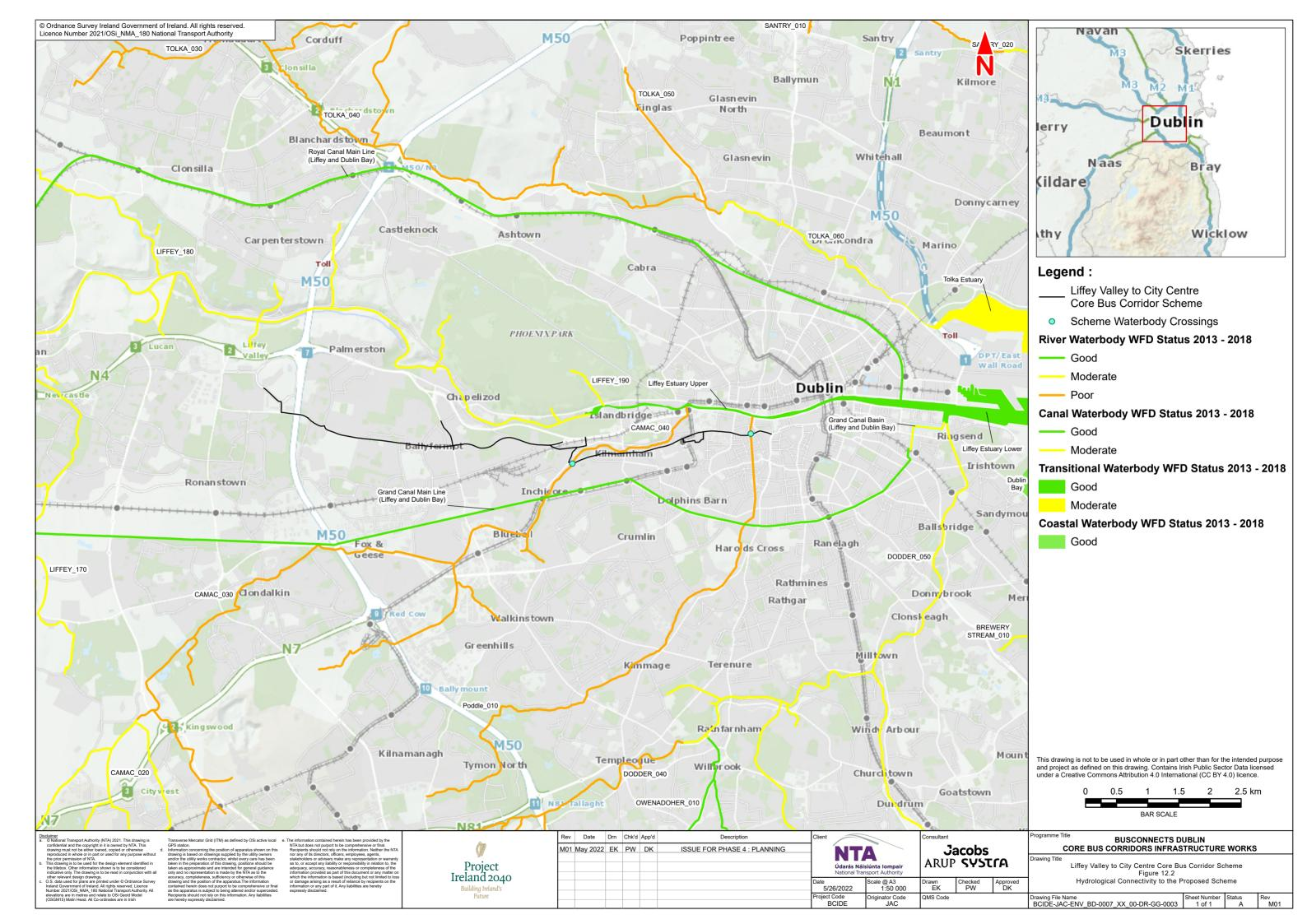




12.2 Hydrological Connectivity to the Proposed Scheme




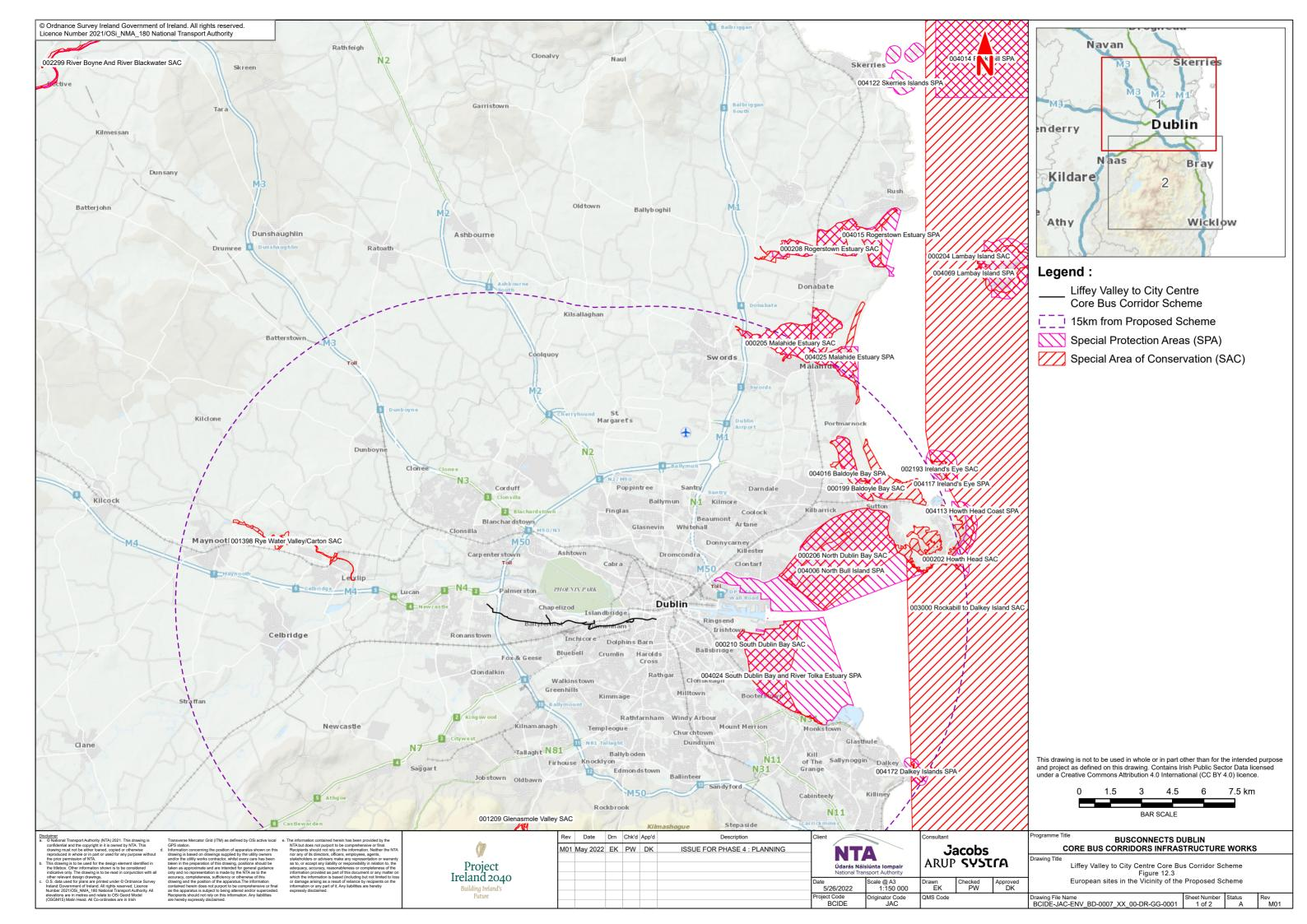


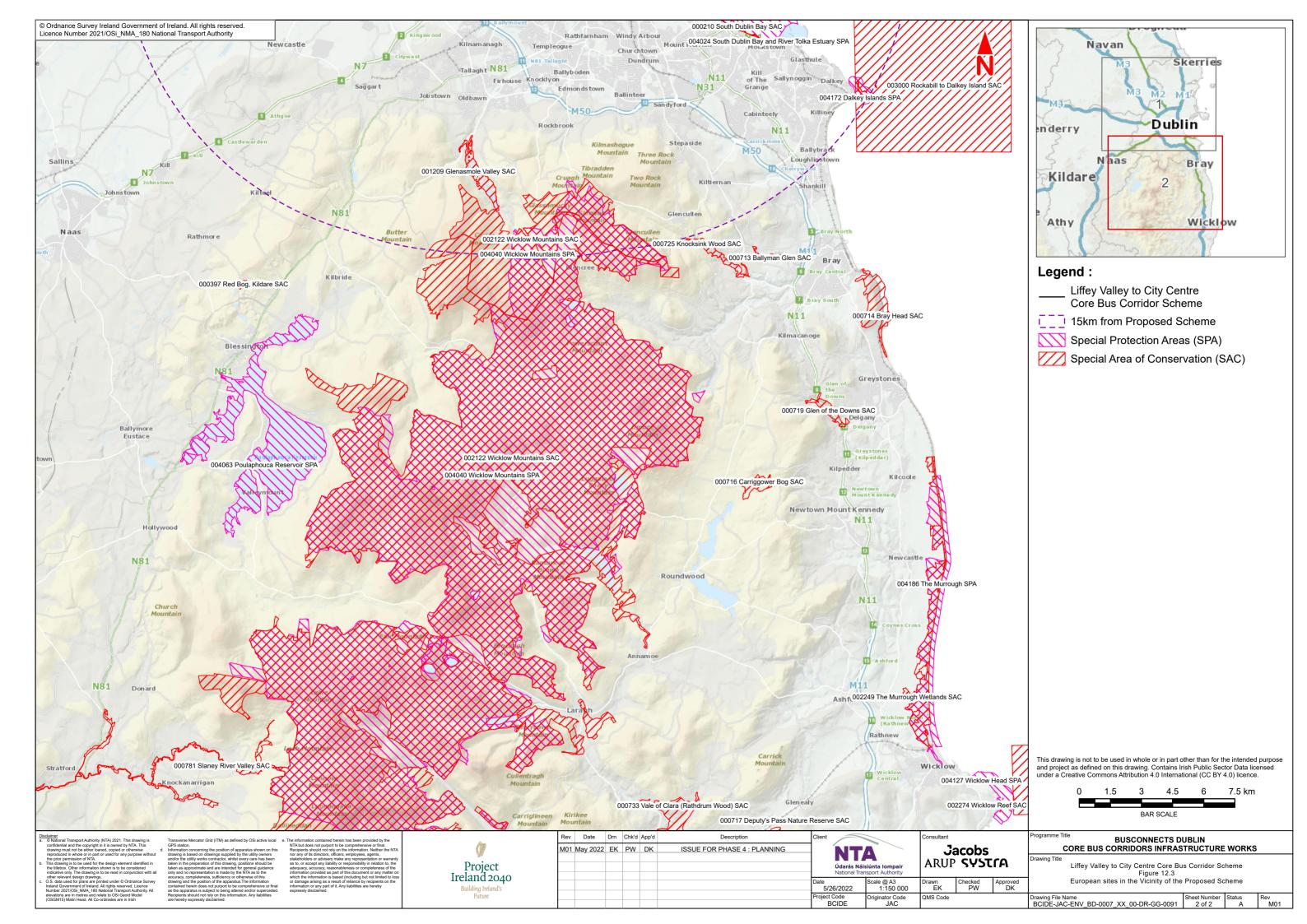


12.3
European Sites in the Vicinity of the Proposed Scheme






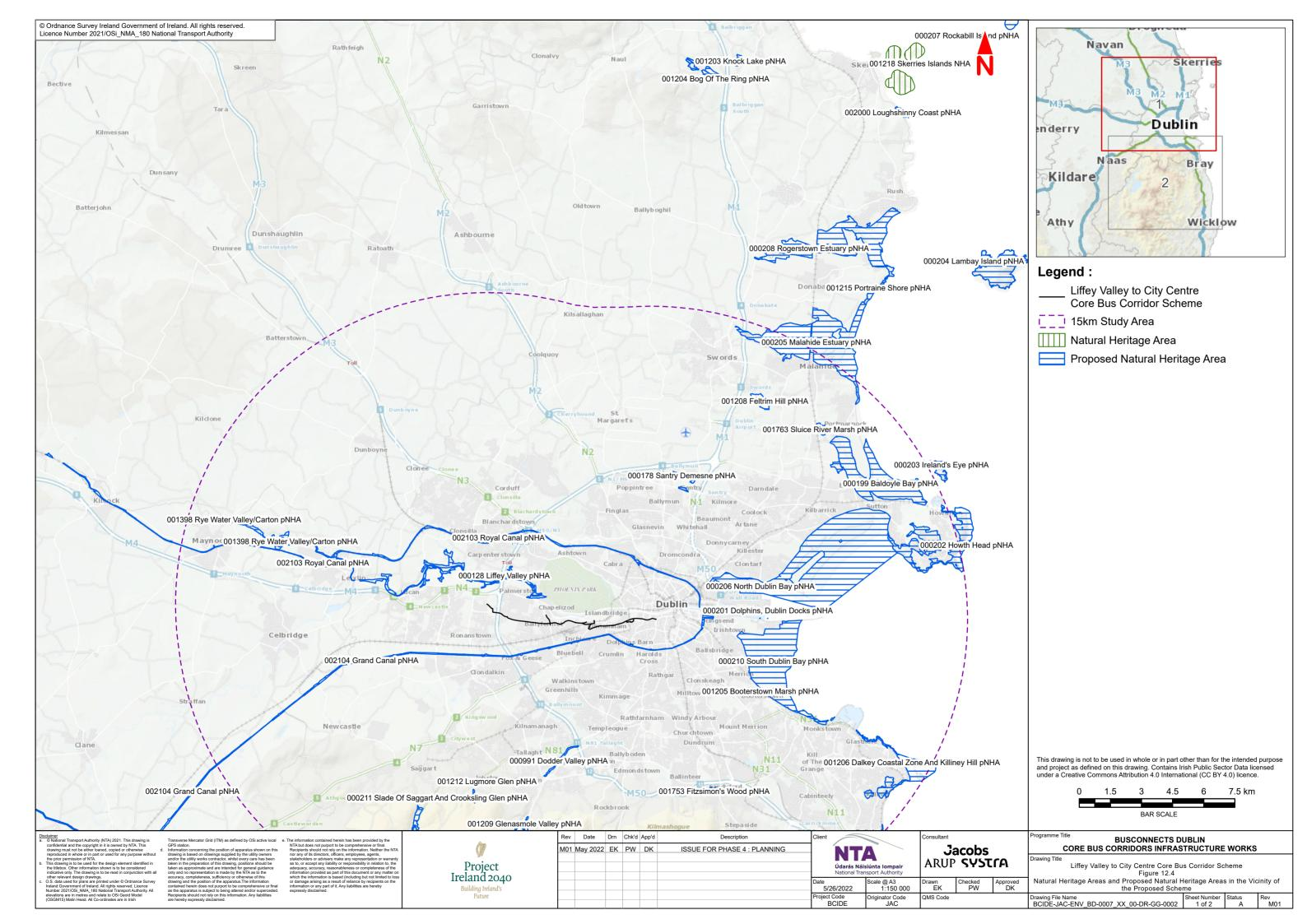


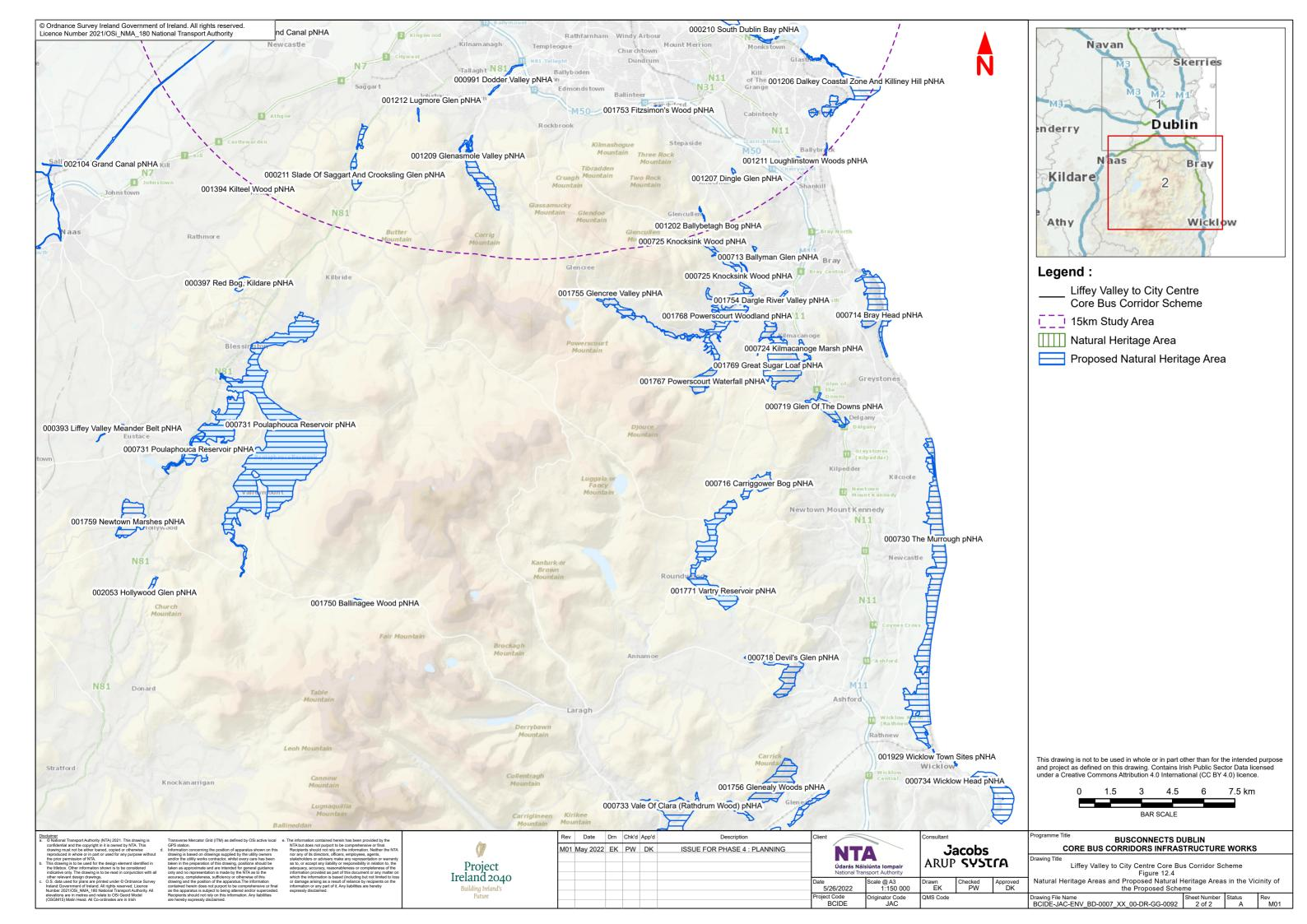


12.4
Natural Heritage Areas and Proposed Natural Heritage Areas in the Vicinity of the Proposed Scheme





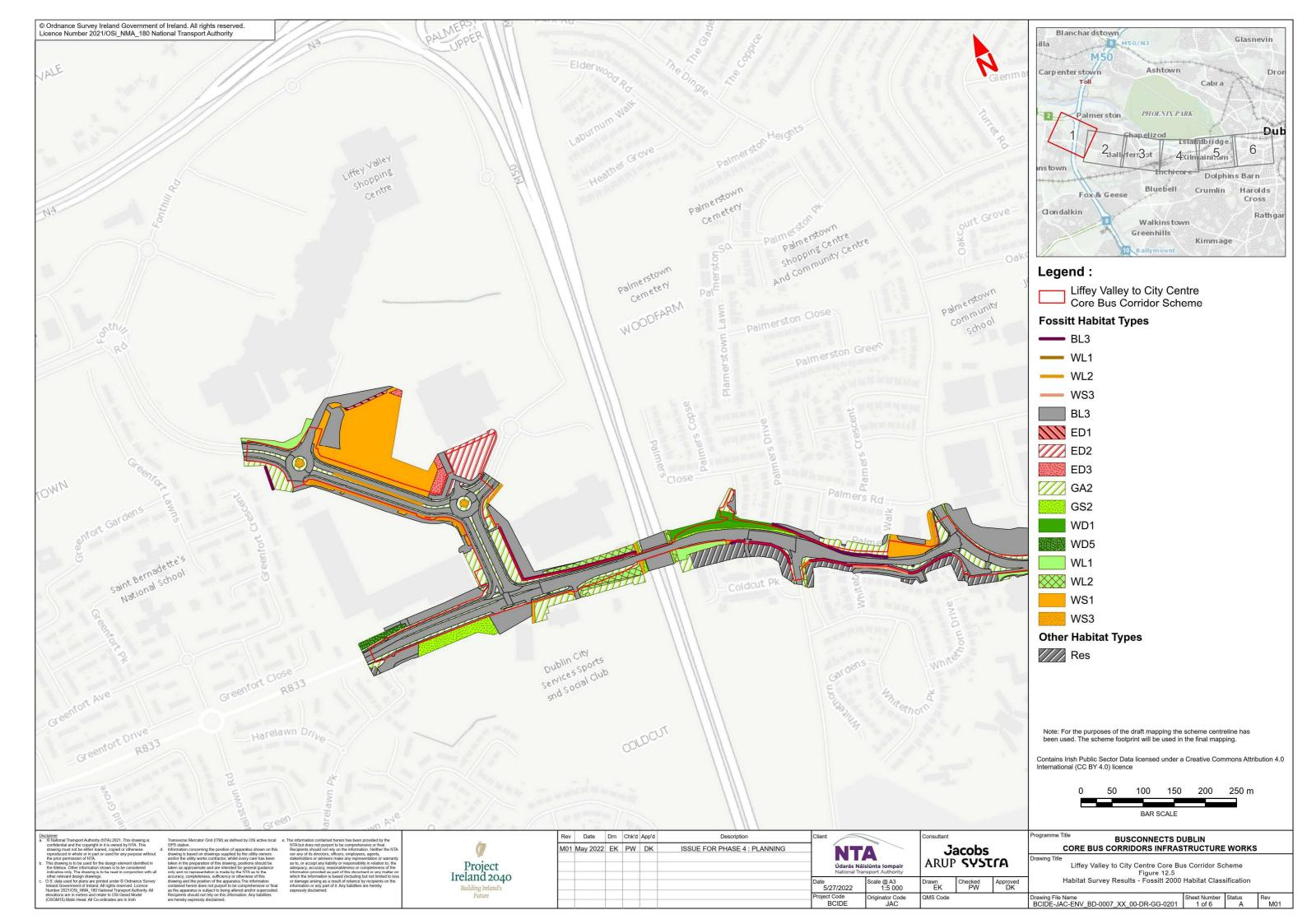


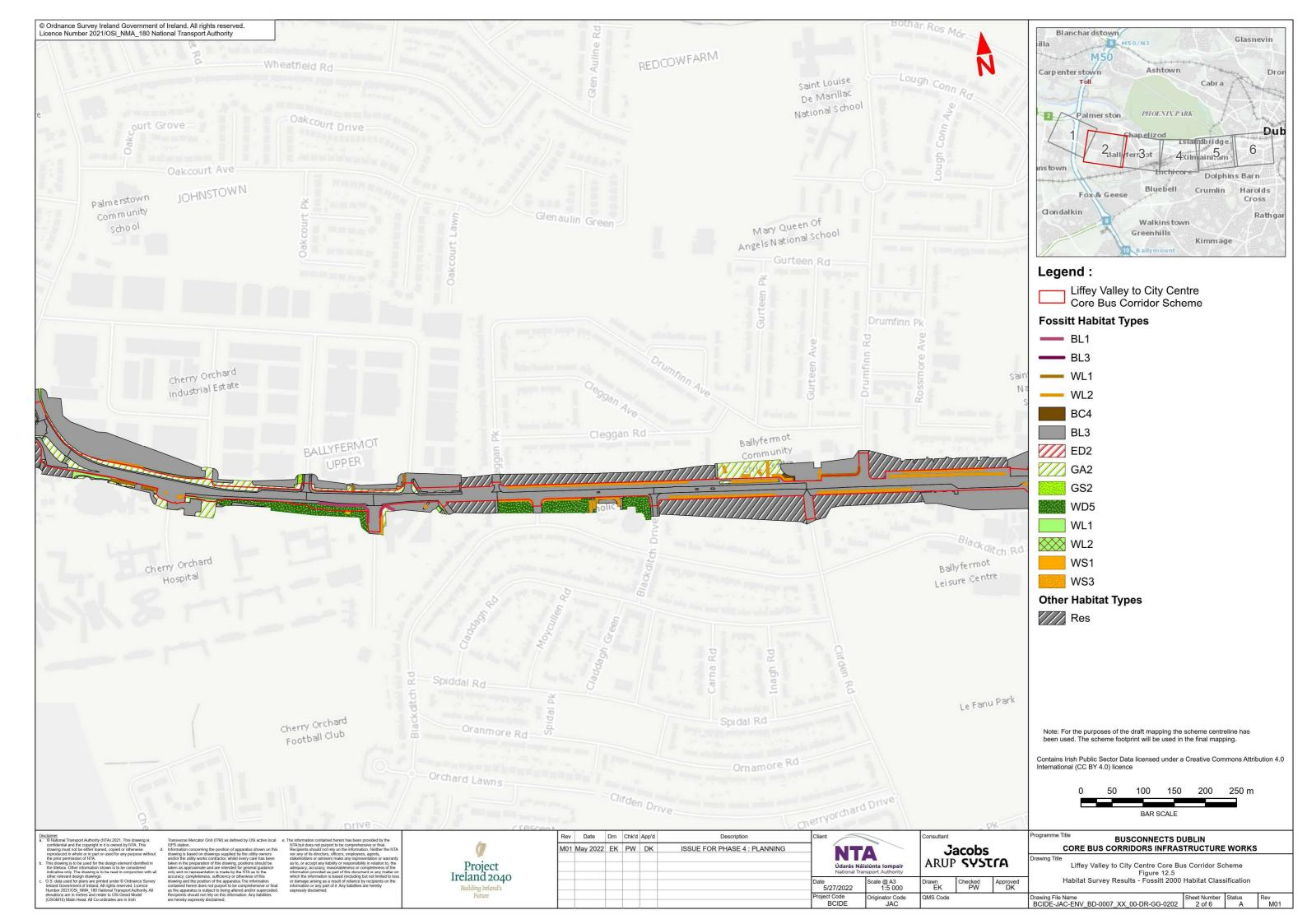


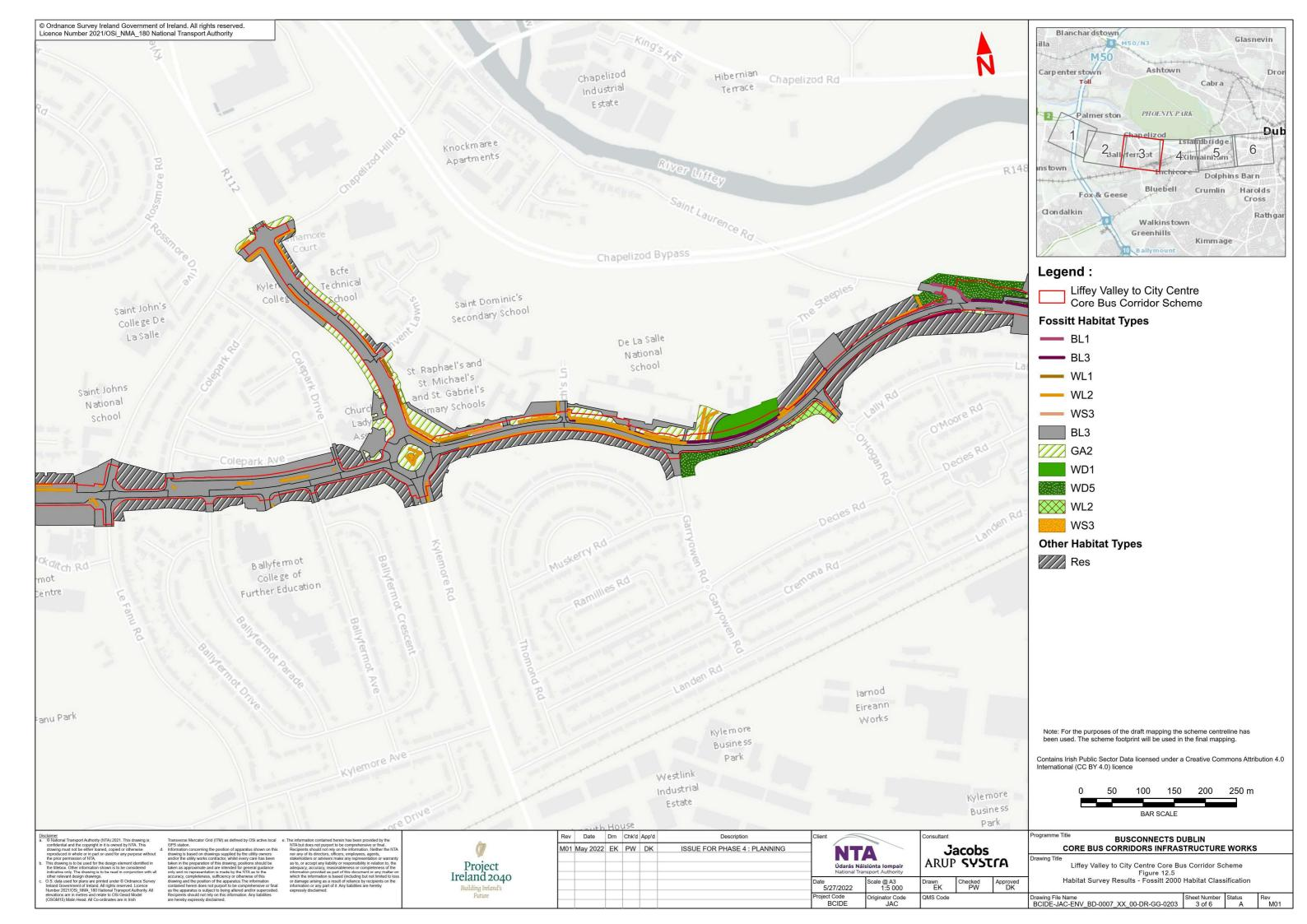
12.5
Habitat Survey Results
- Fossitt 2000 Habitat
Classification

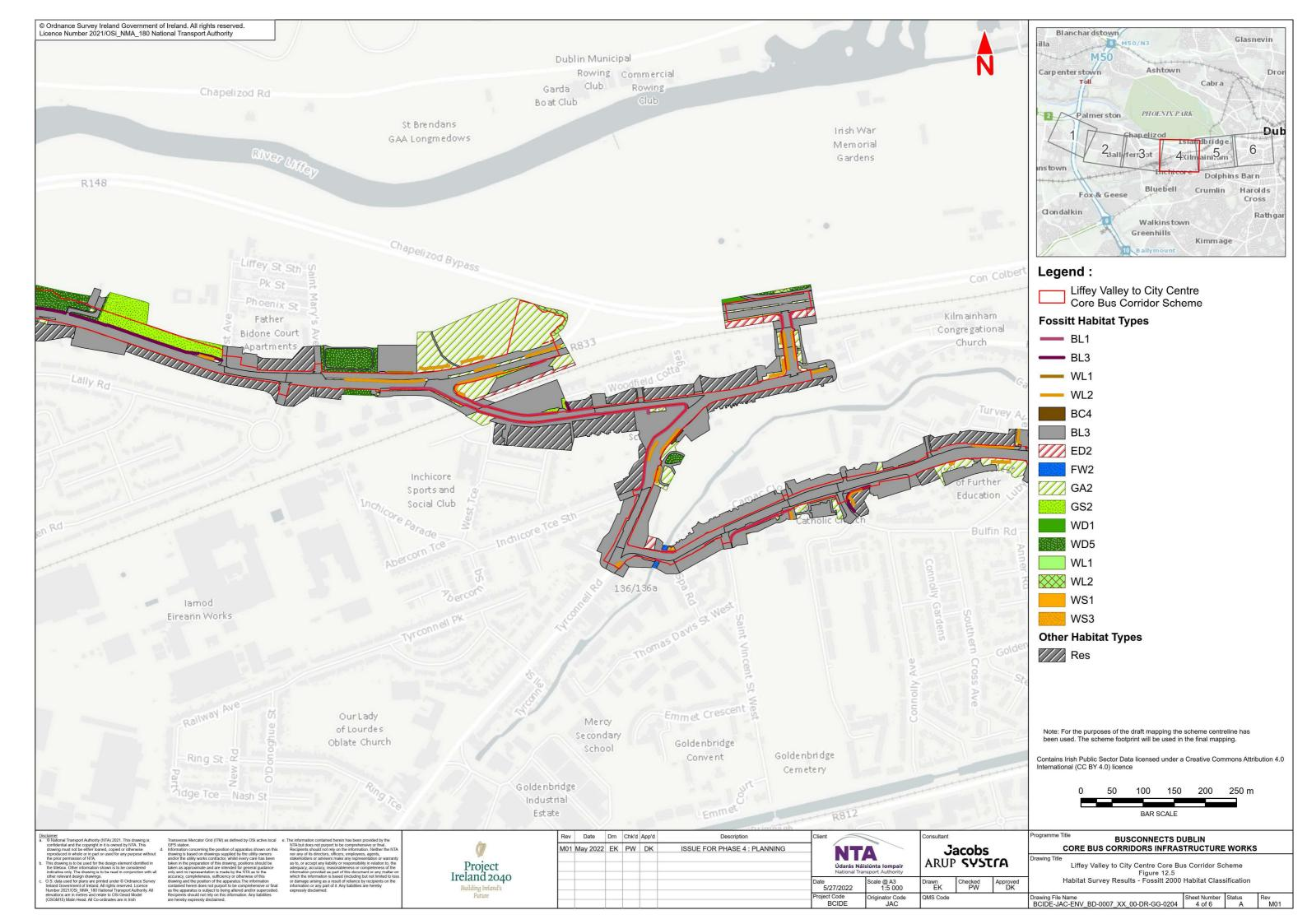


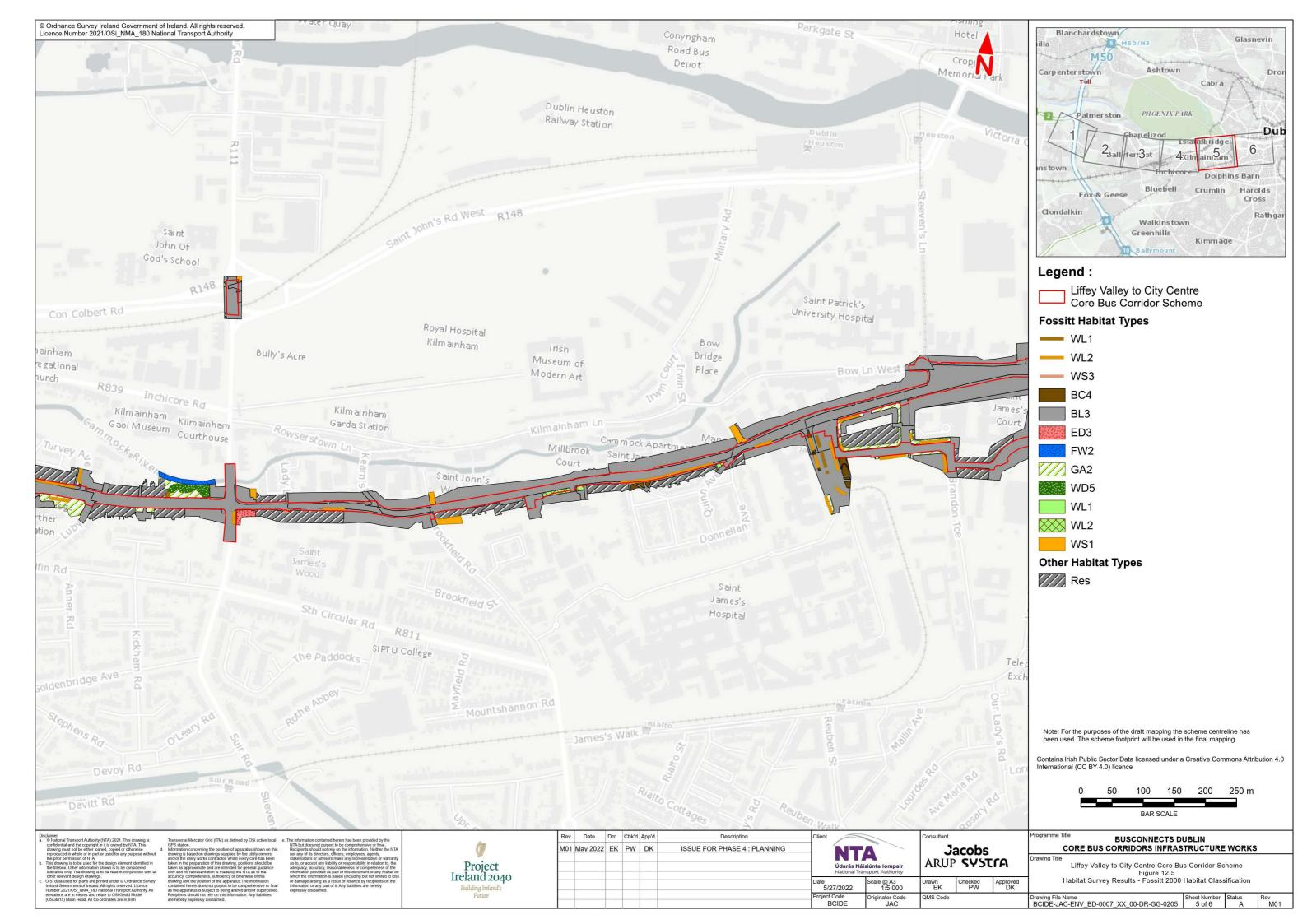


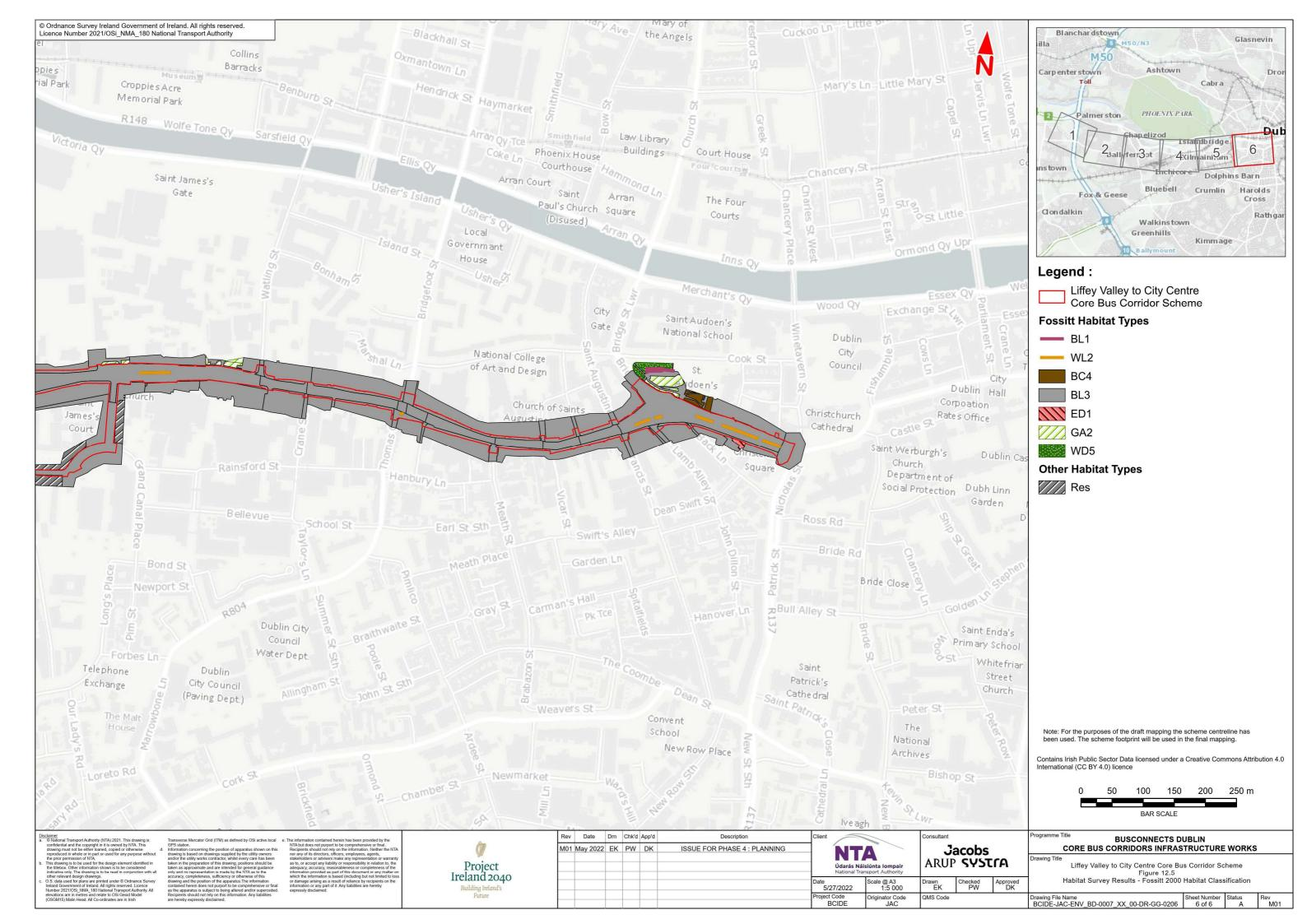








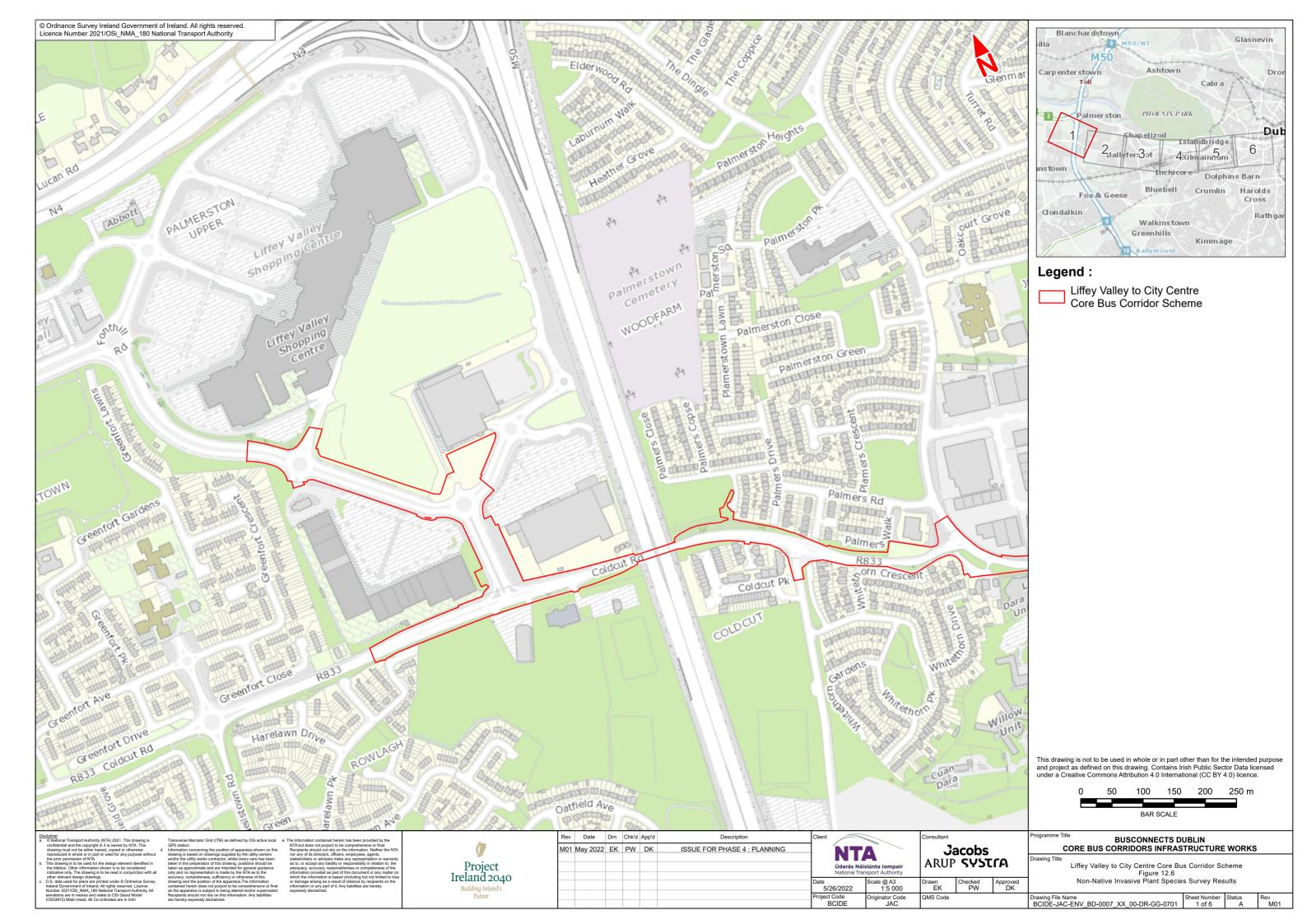


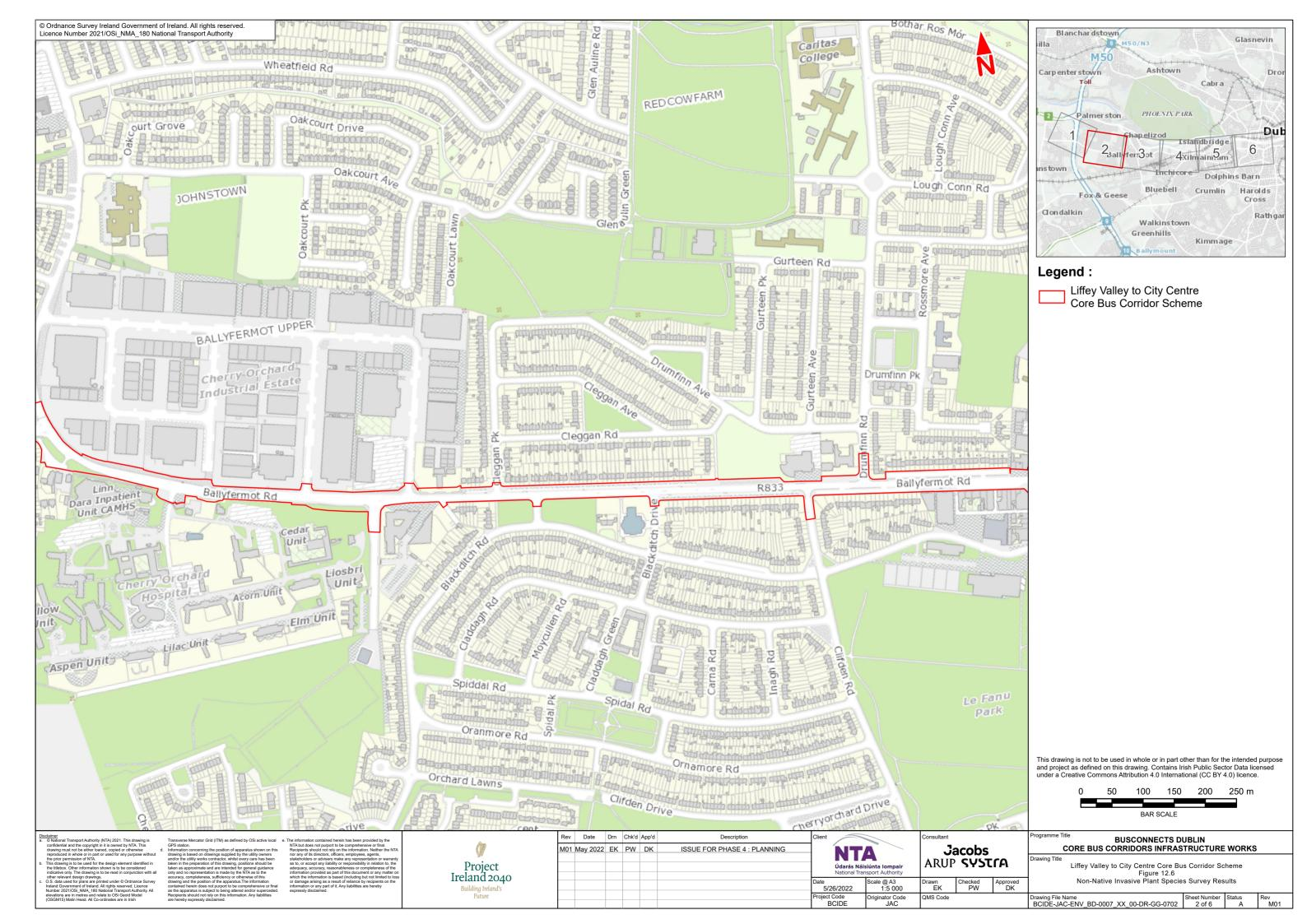


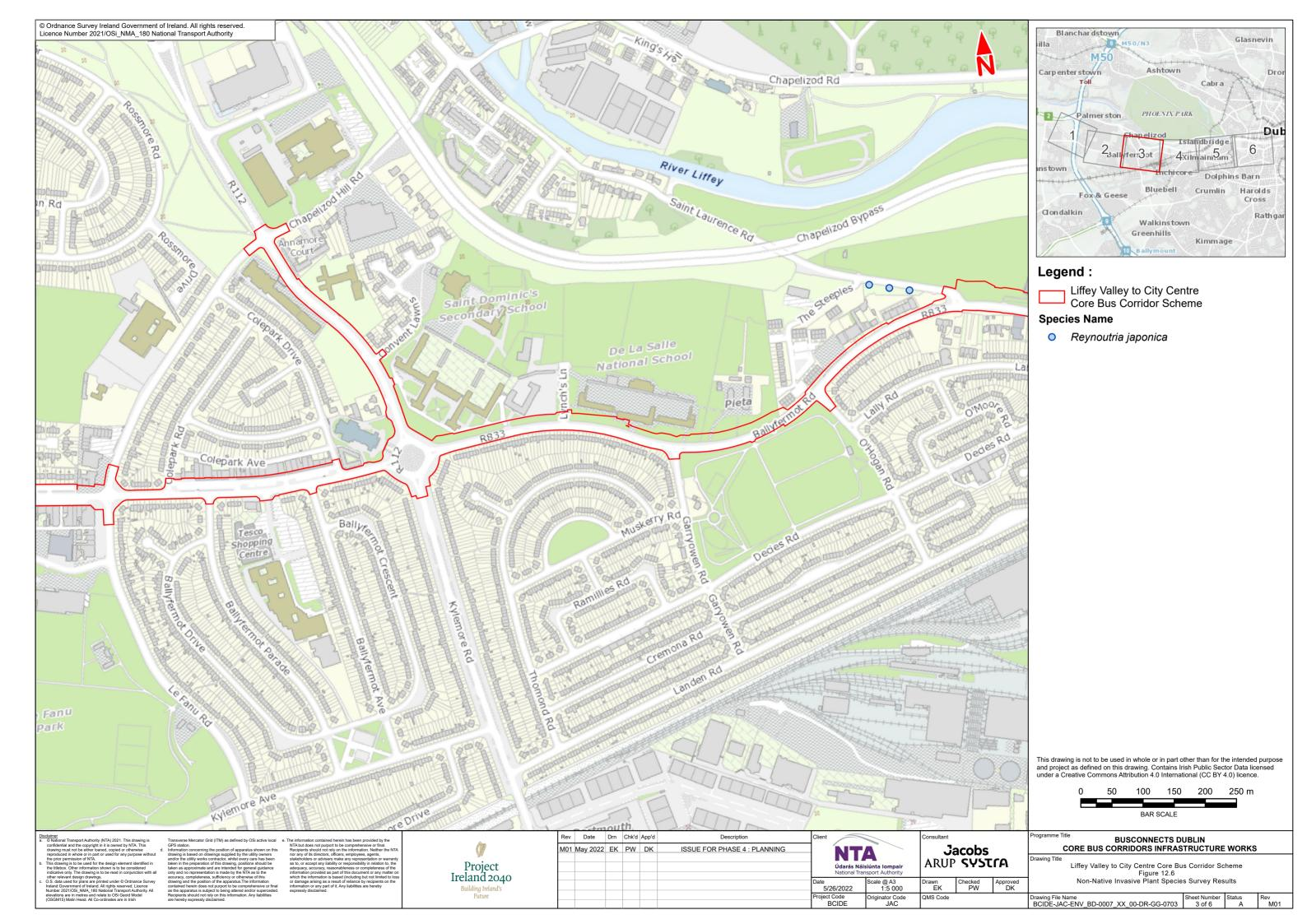
12.6 Non-Native Invasive Plant Species Survey Results

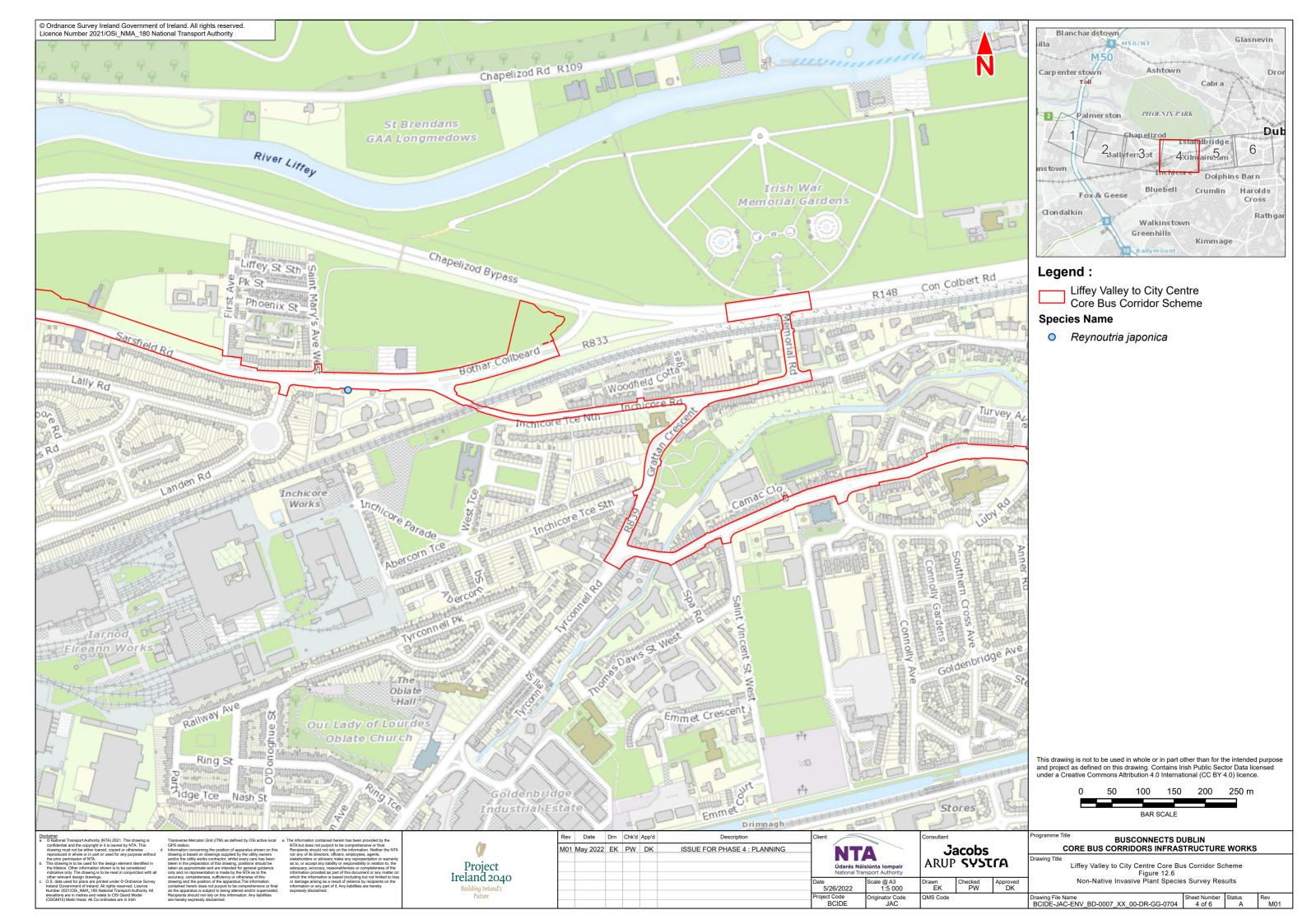


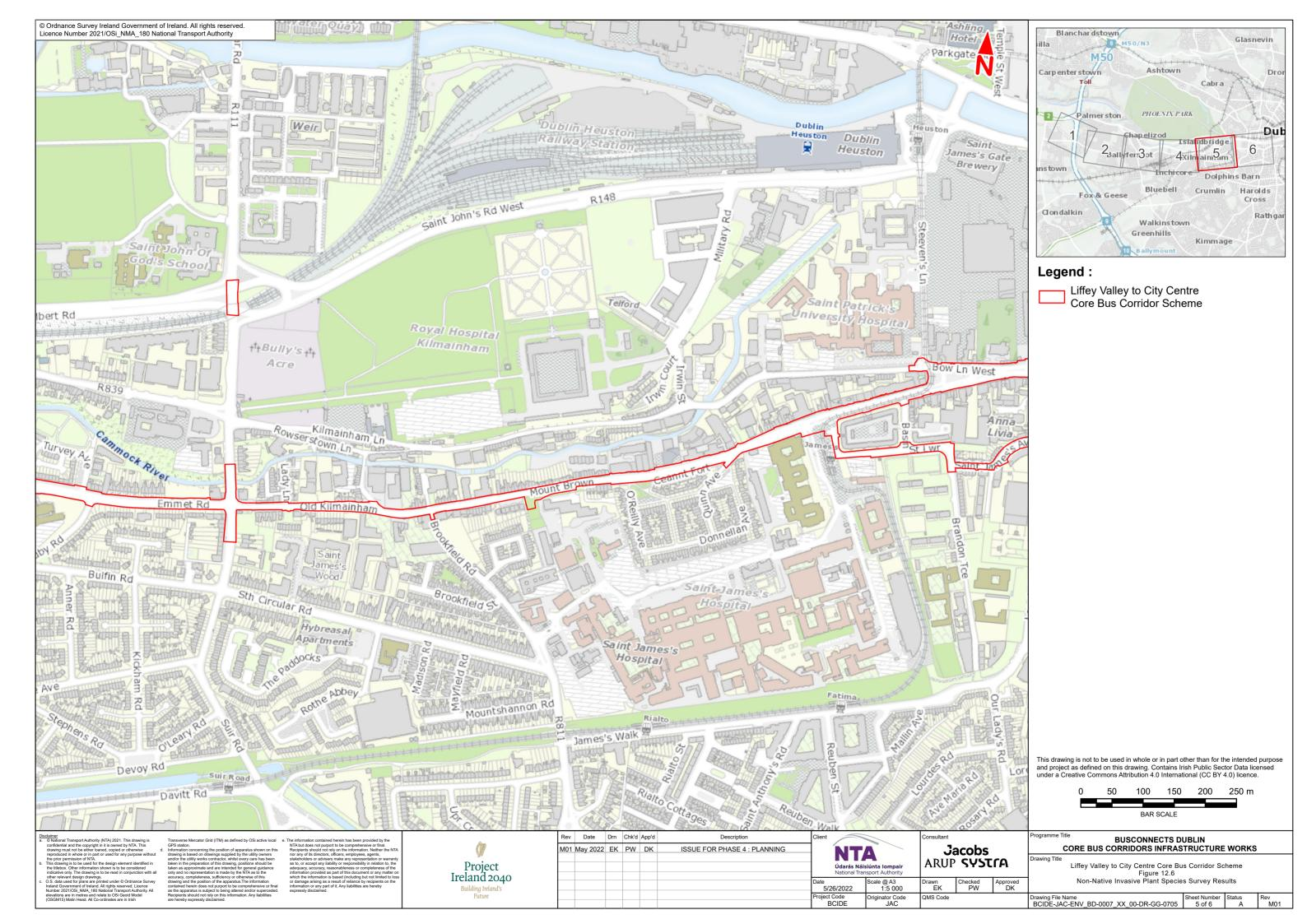


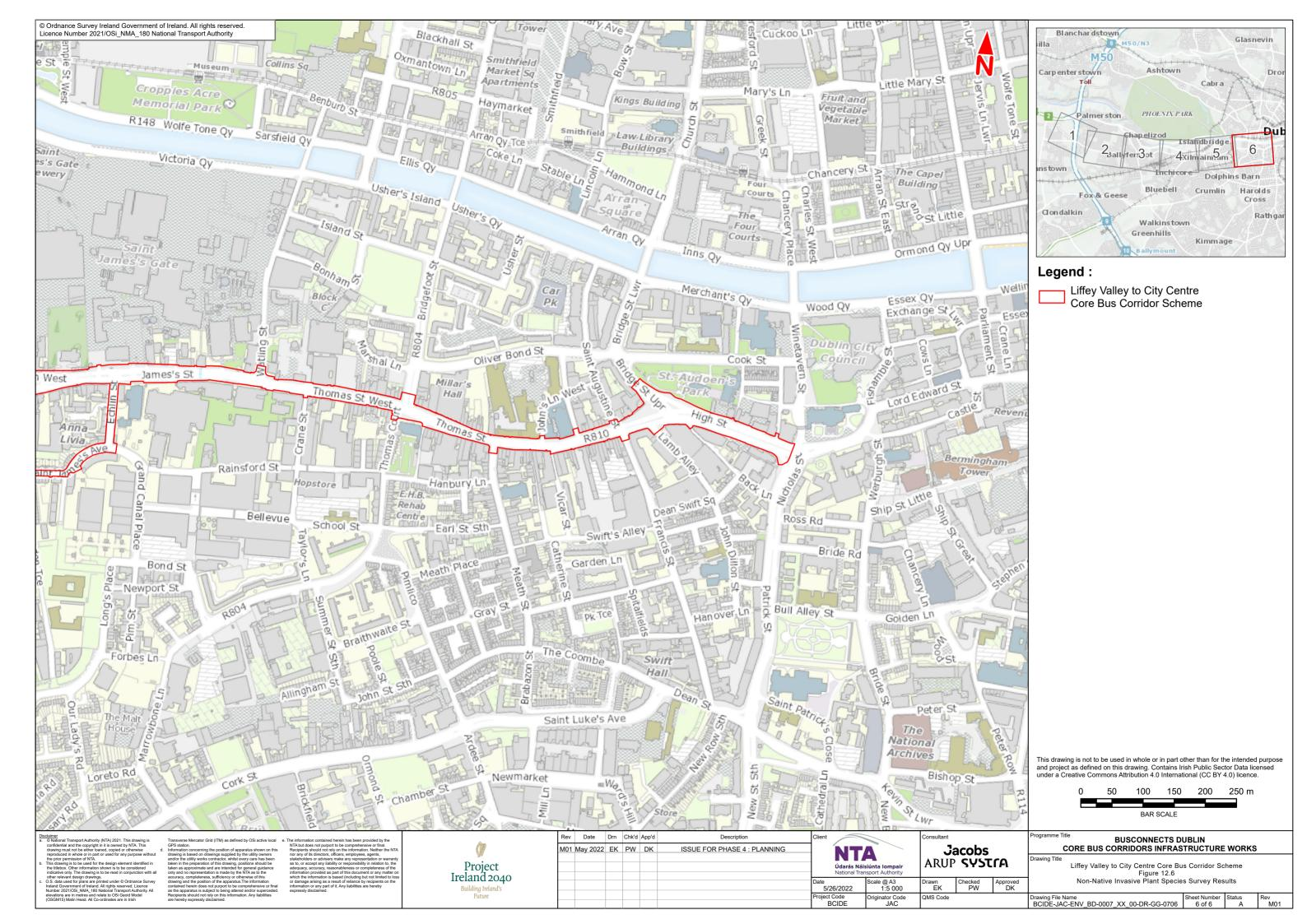








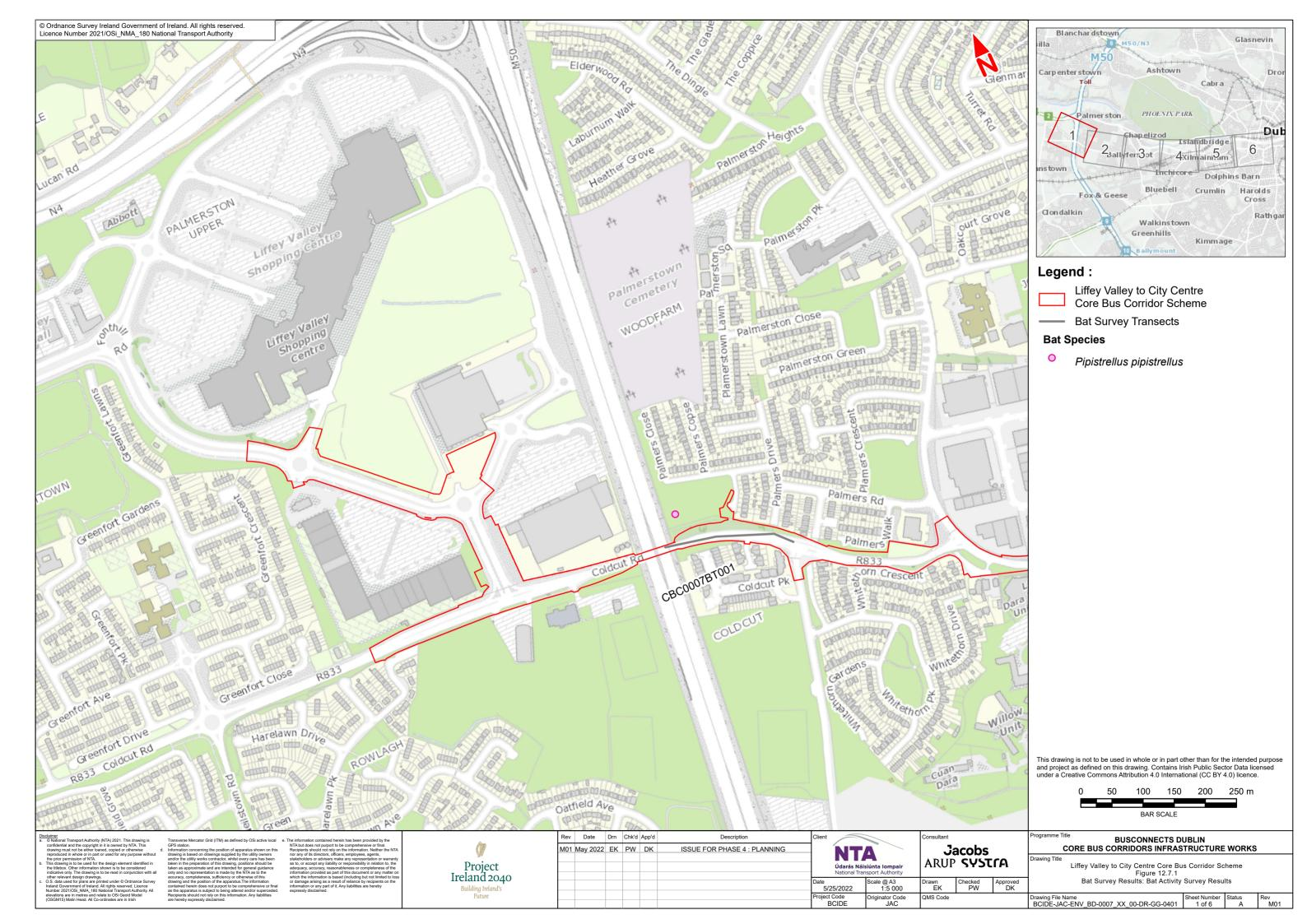


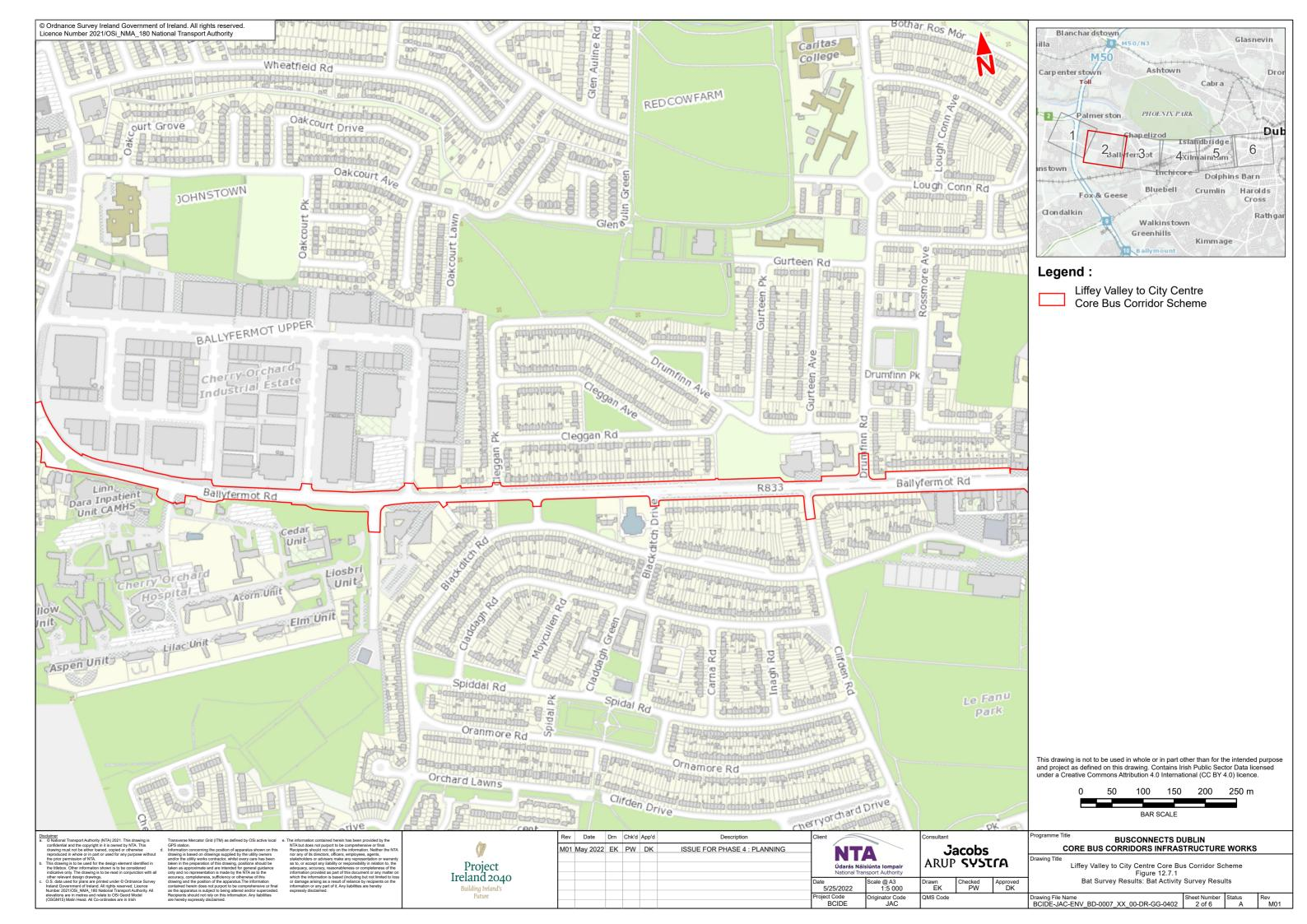


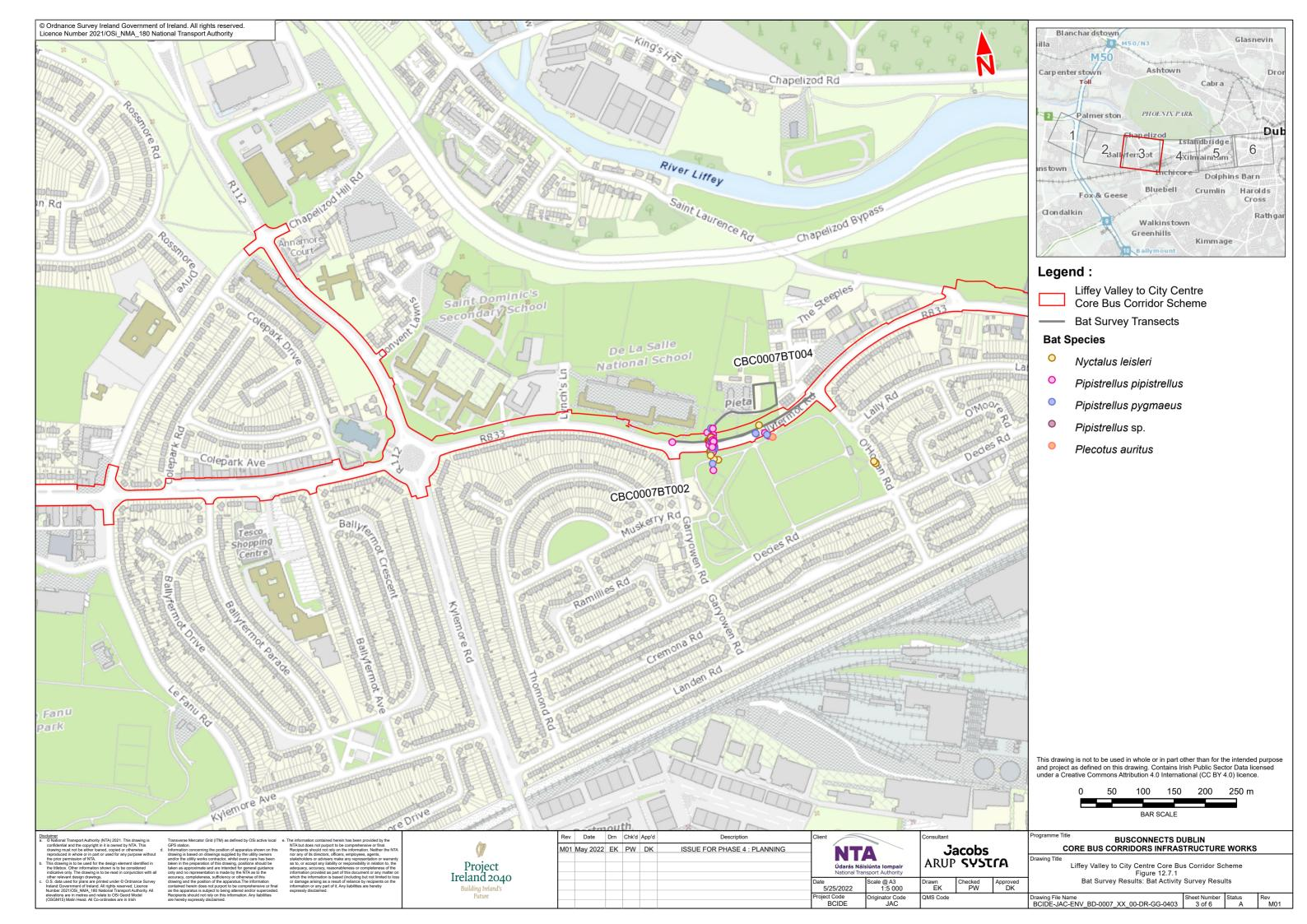
12.7.1
Bat Survey Results:
Bat Activity Survey Results

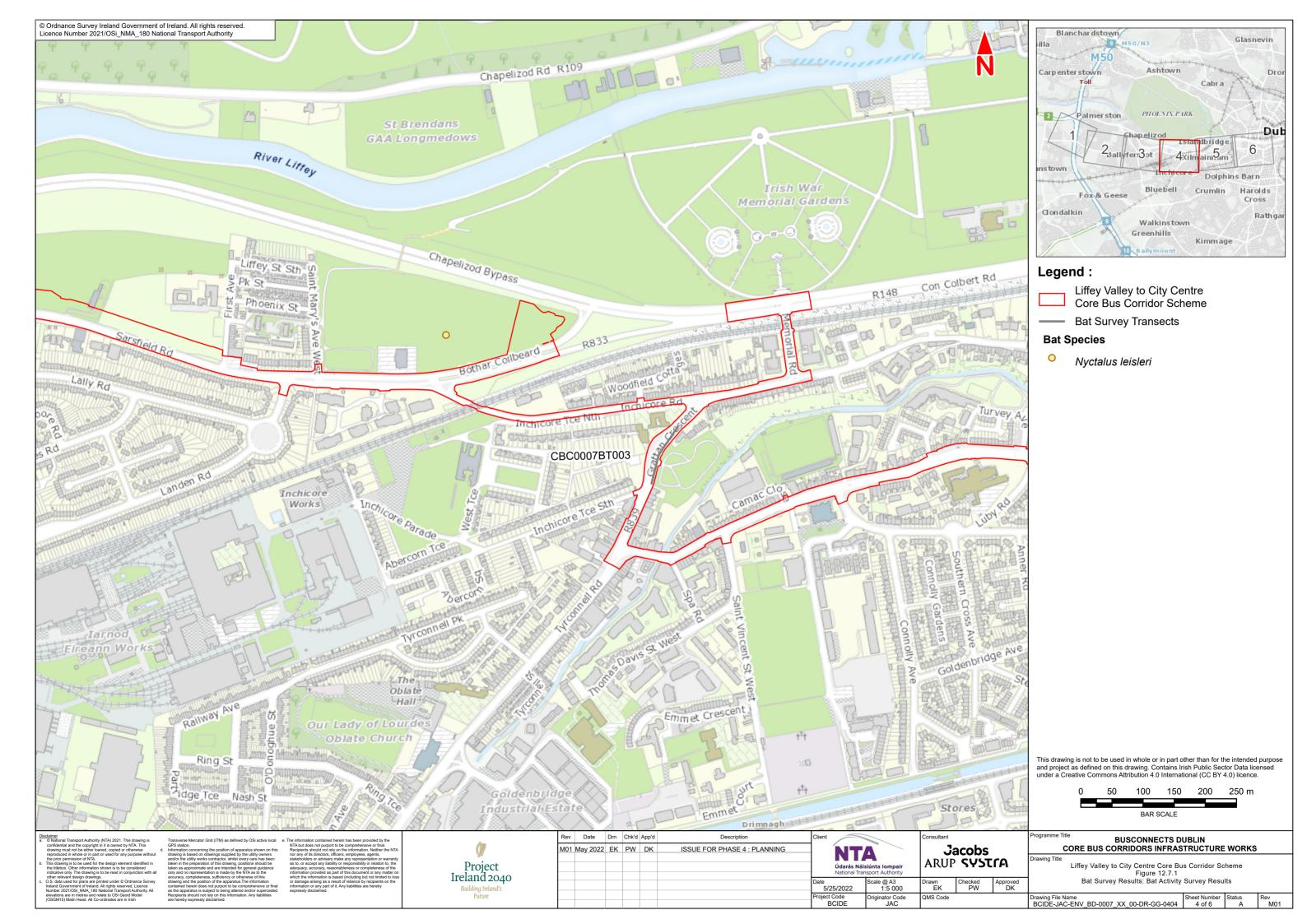


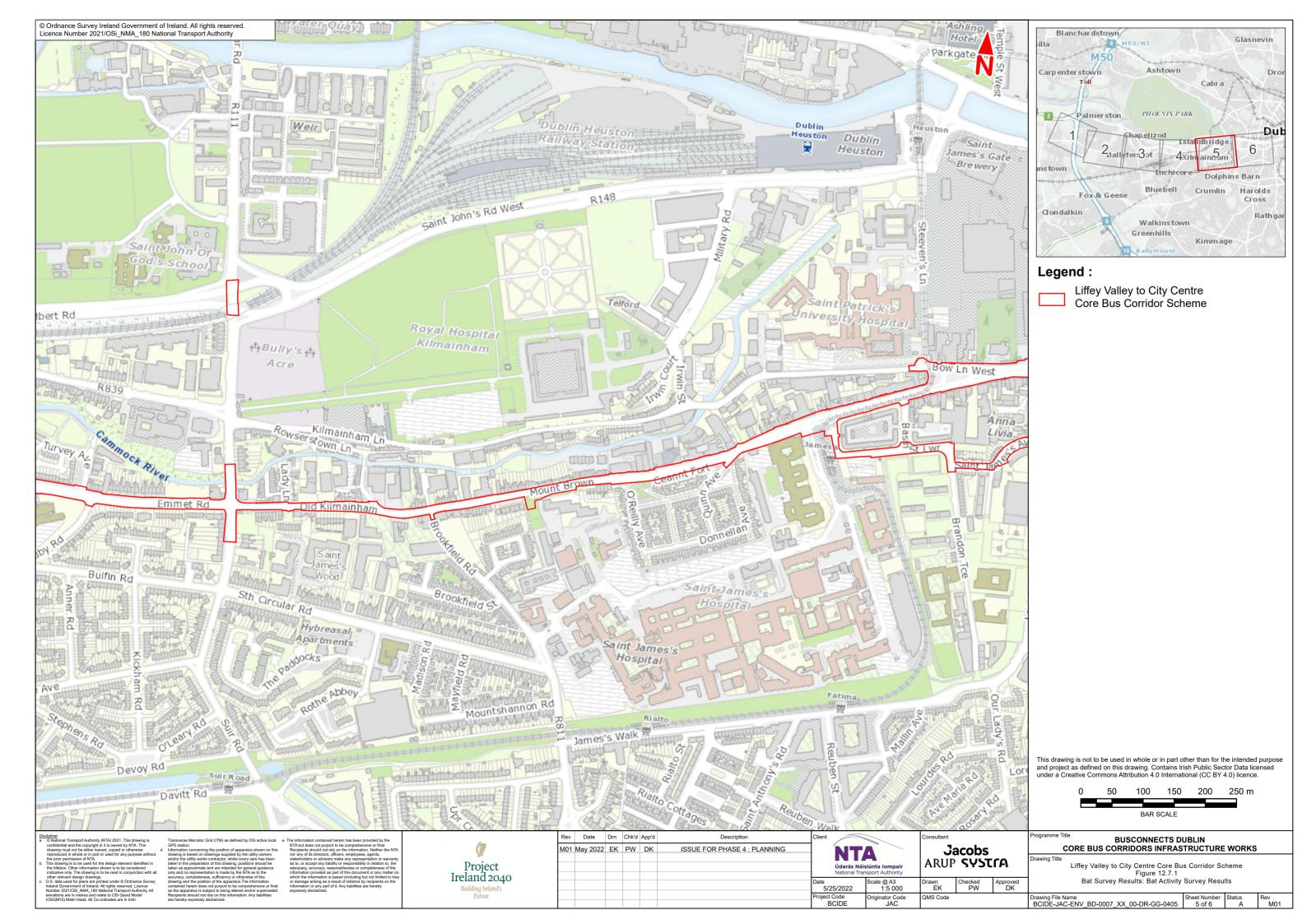


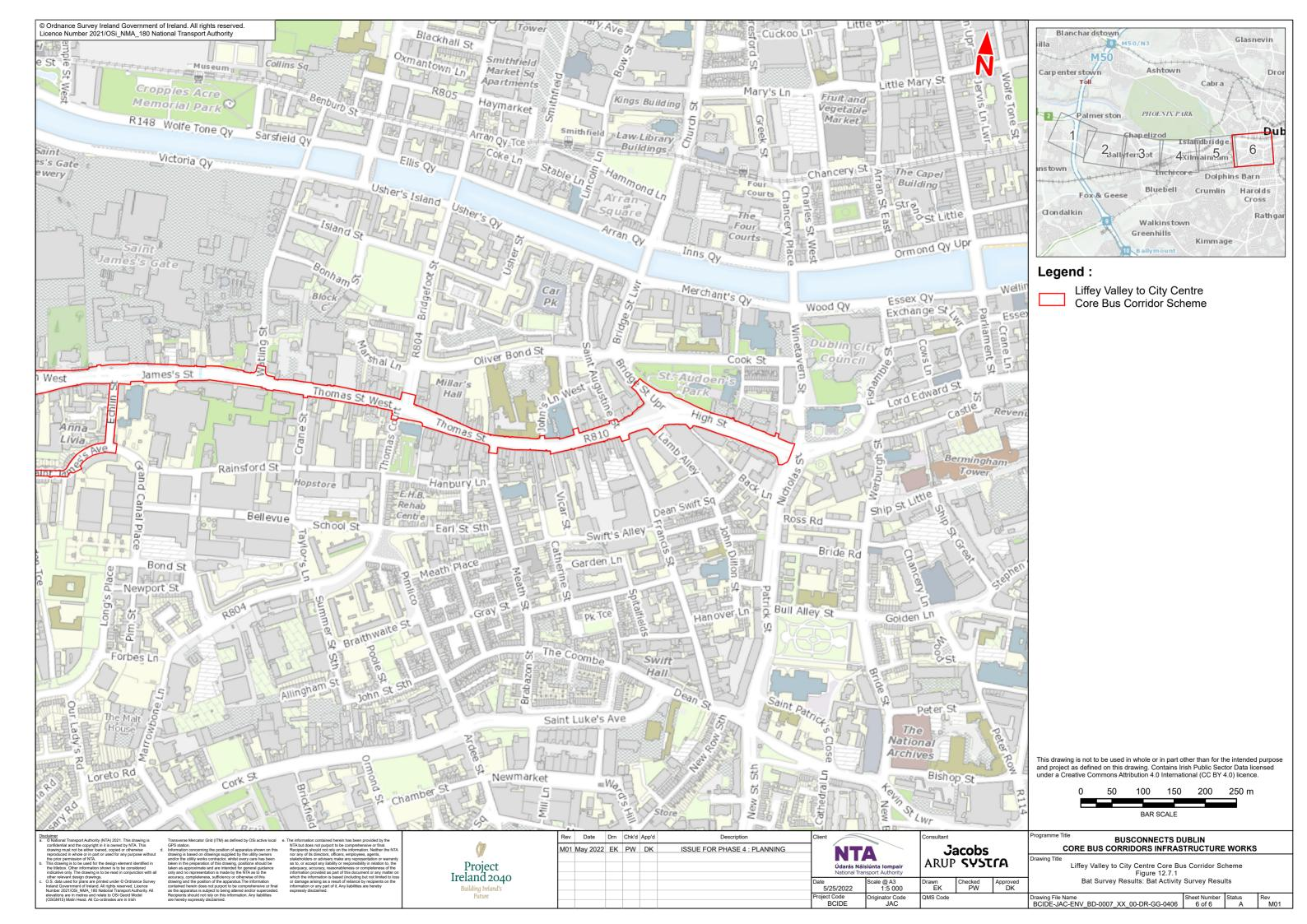









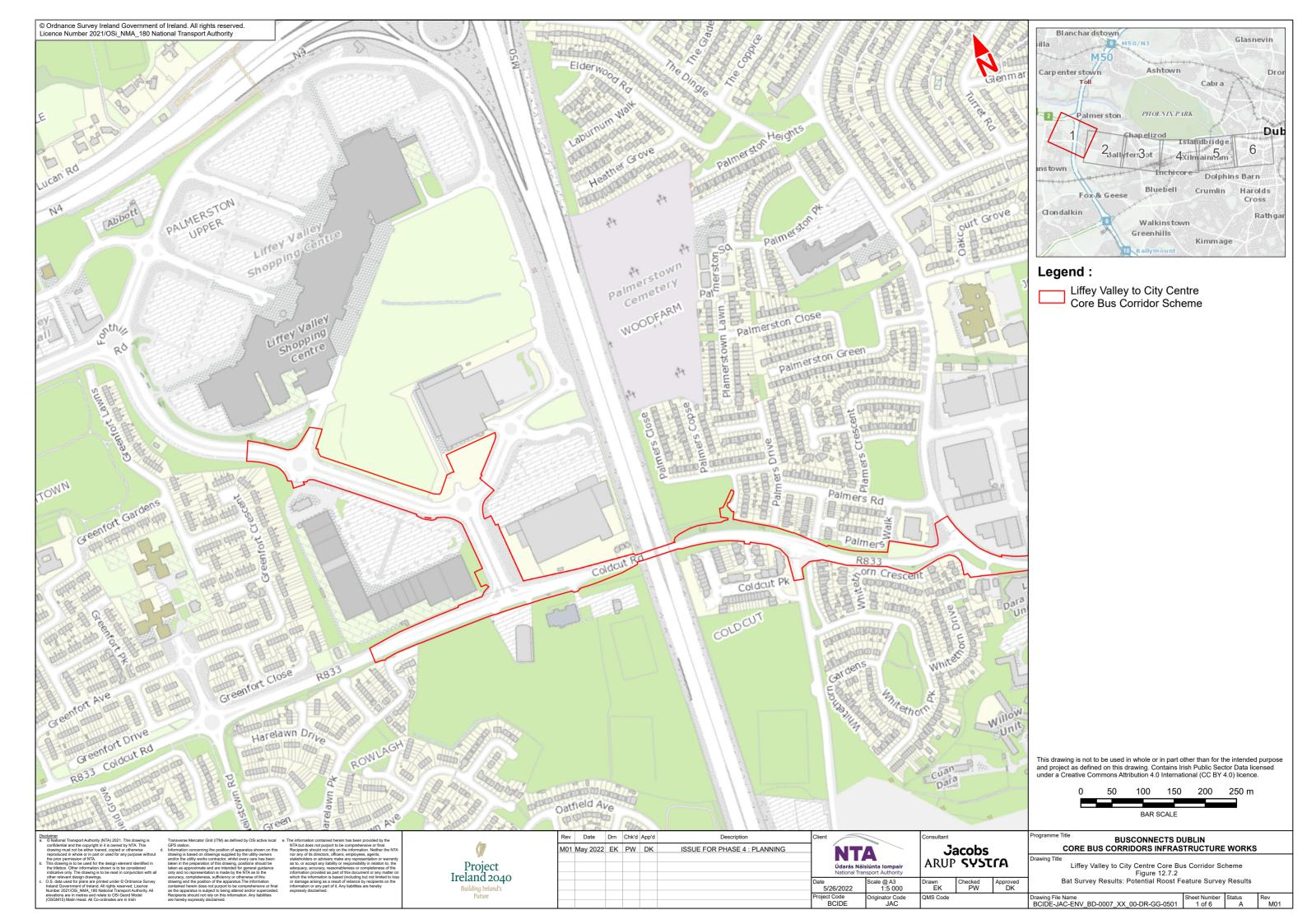


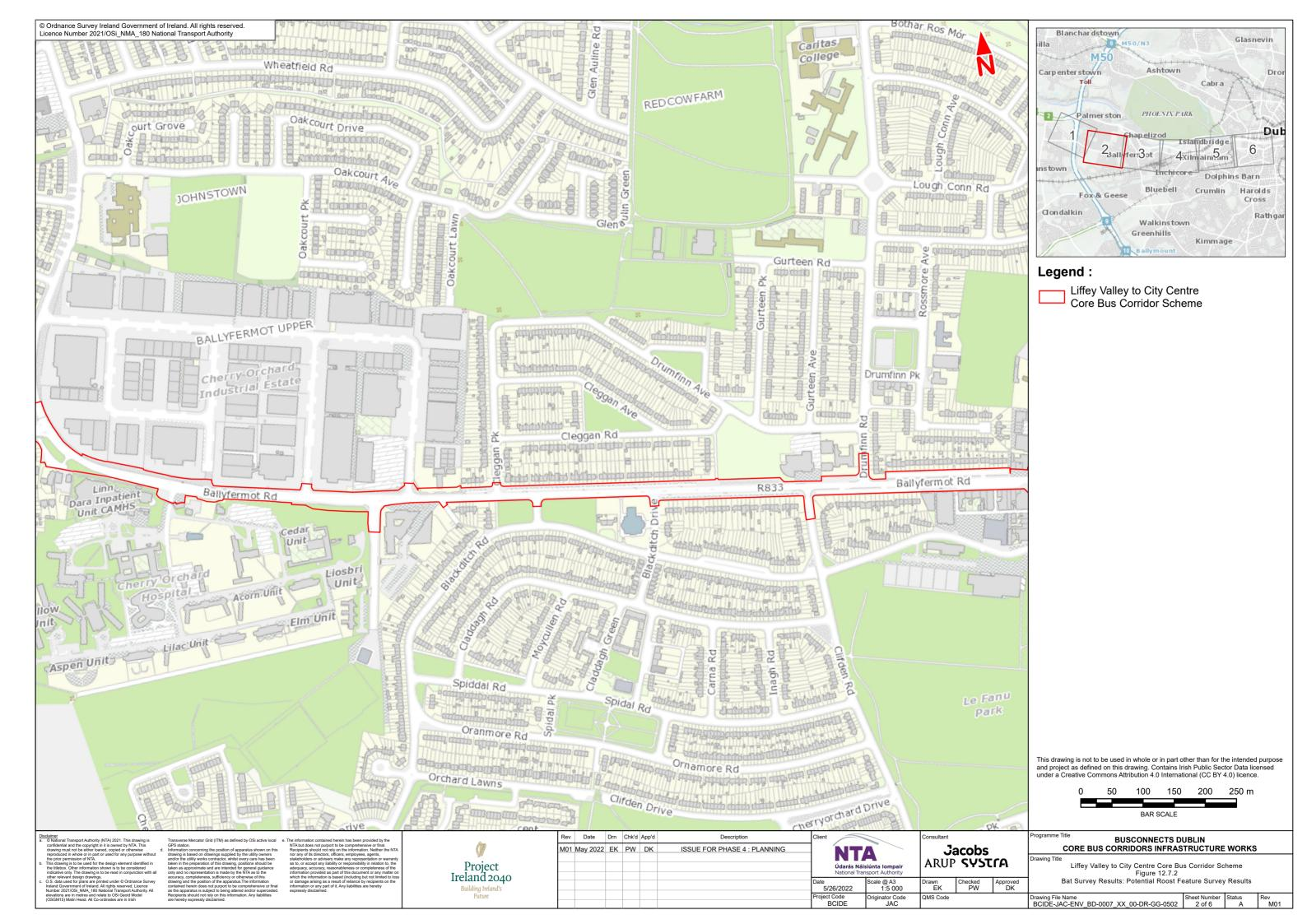


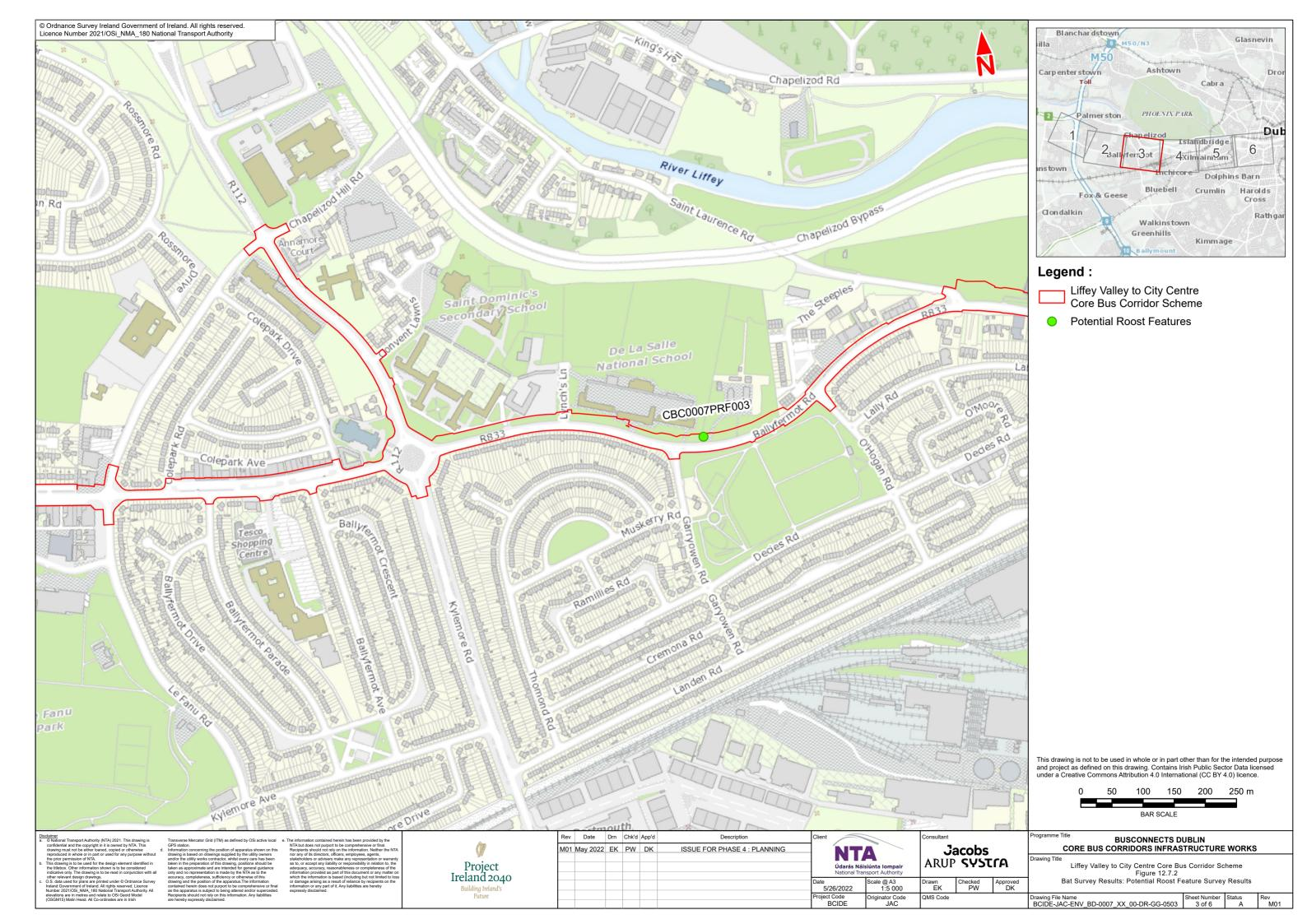
12.7.2
Bat Survey Results:
Potential Roost Feature
Survey Results

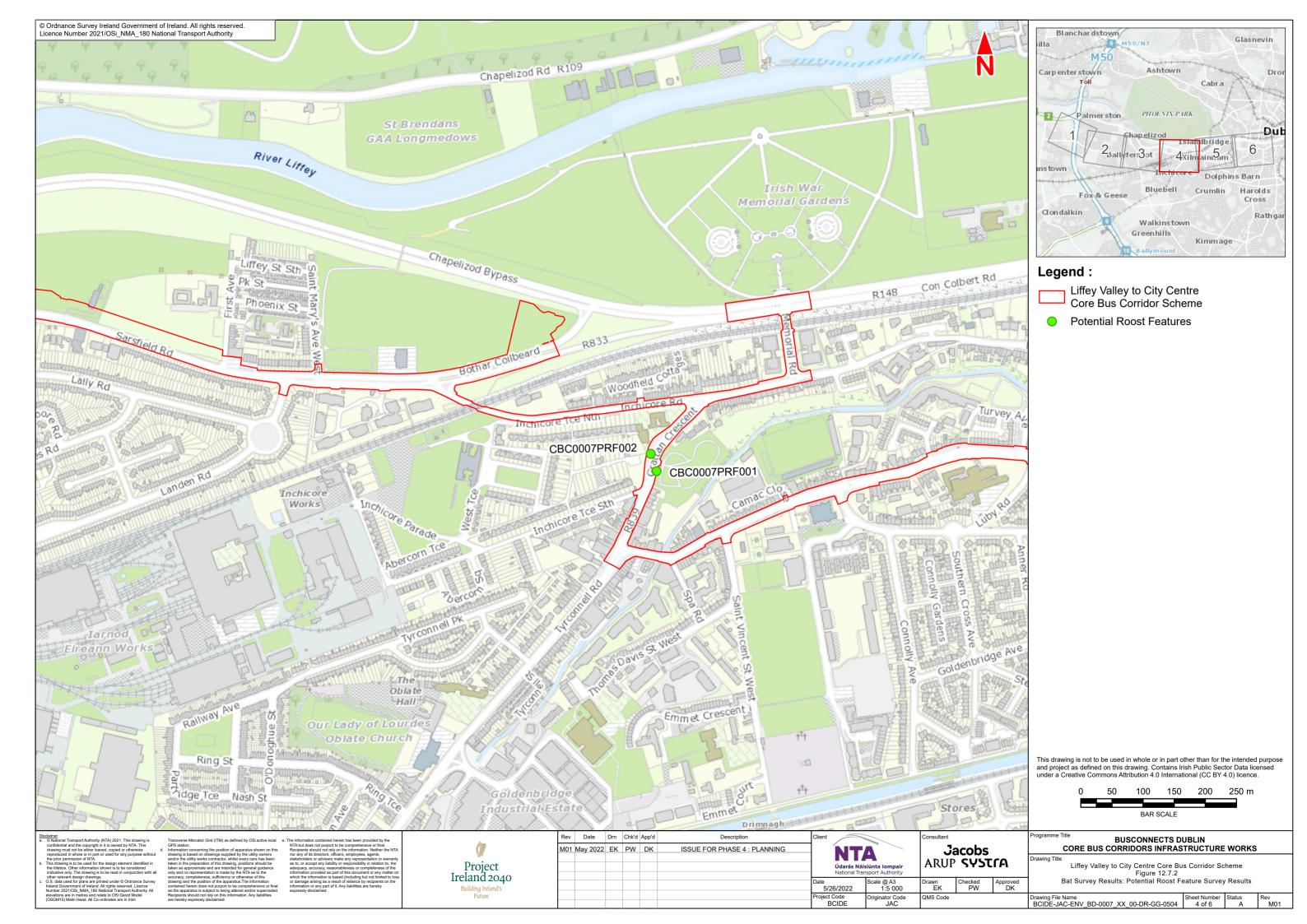


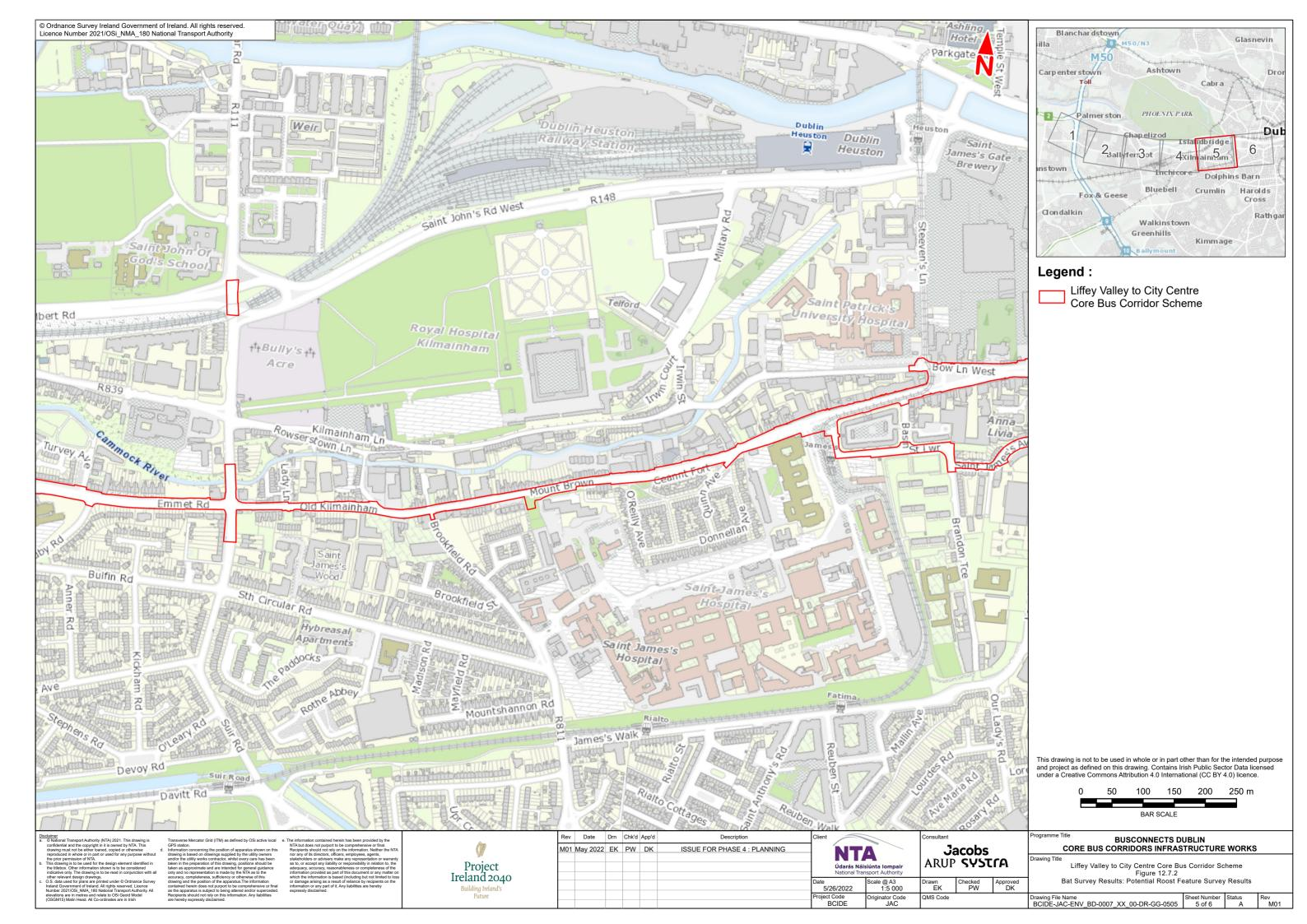


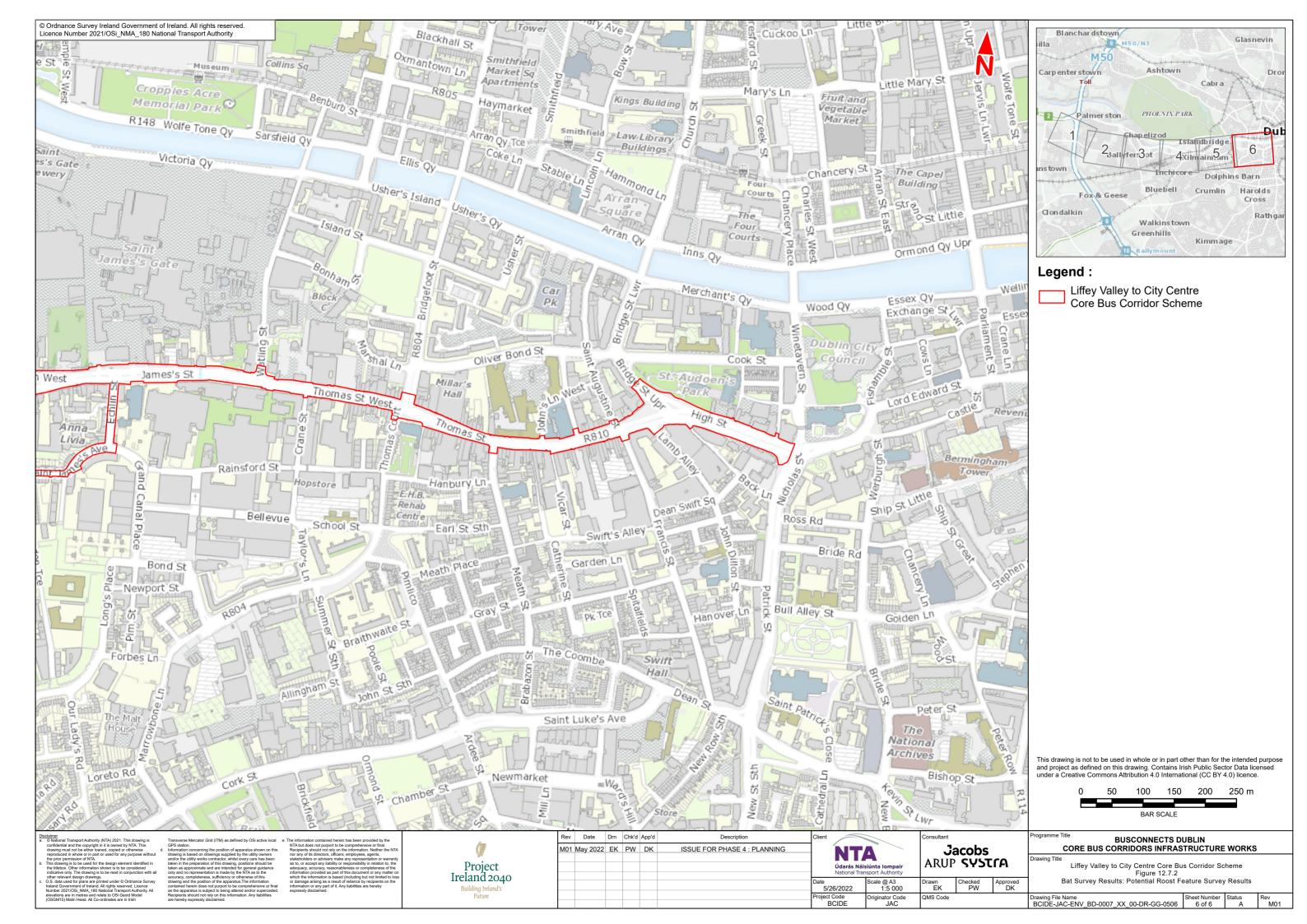












**12.8**Wintering Bird Survey Results





